## Trails of the EBMUD Mokelumne Watershed Lands

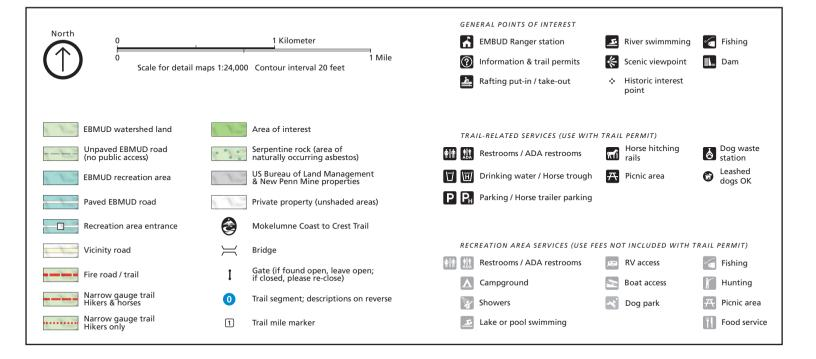


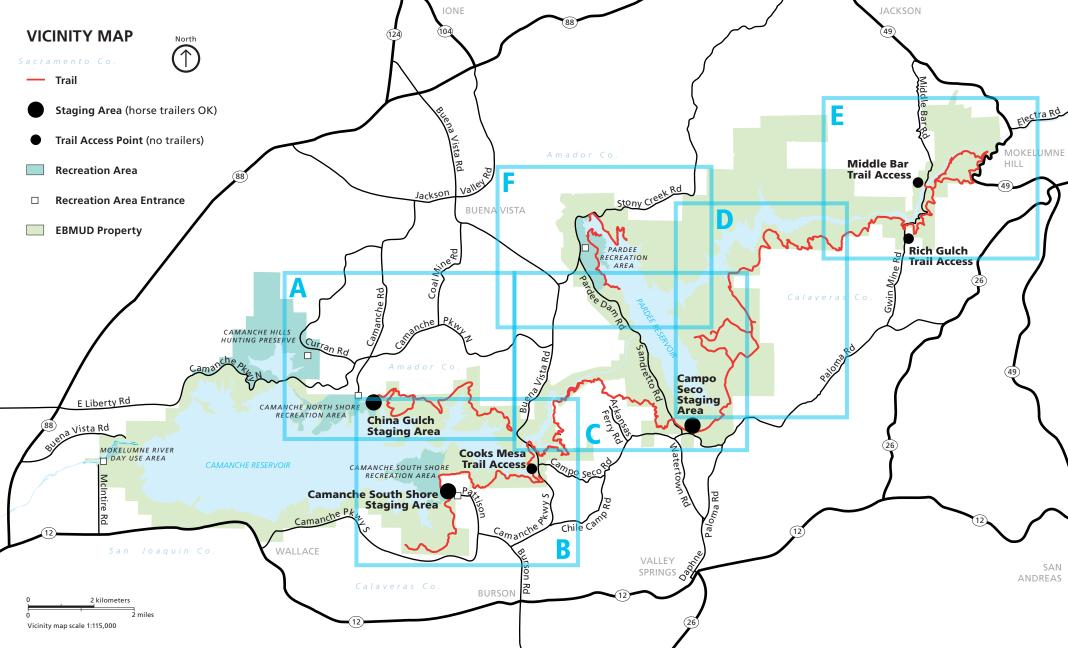
Featuring the Mokelumne Coast to Crest Trail

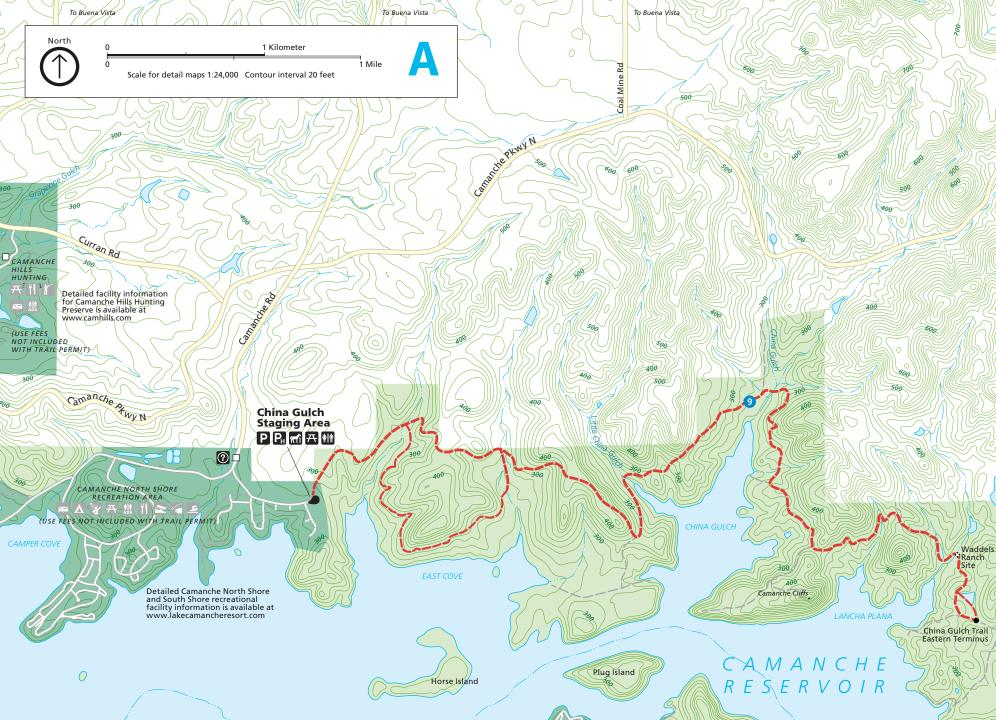
## Trail Use Permit Required

Permits available for purchase at EBMUD recreation area entrance gates for Pardee, Camanche North Shore, Camanche South Shore, and EBMUD's Mokelumne Watershed & Recreation Headquarters on Camanche Parkway S, or online at *ebmud.com/recreation*. For more information call 209-772-8204.

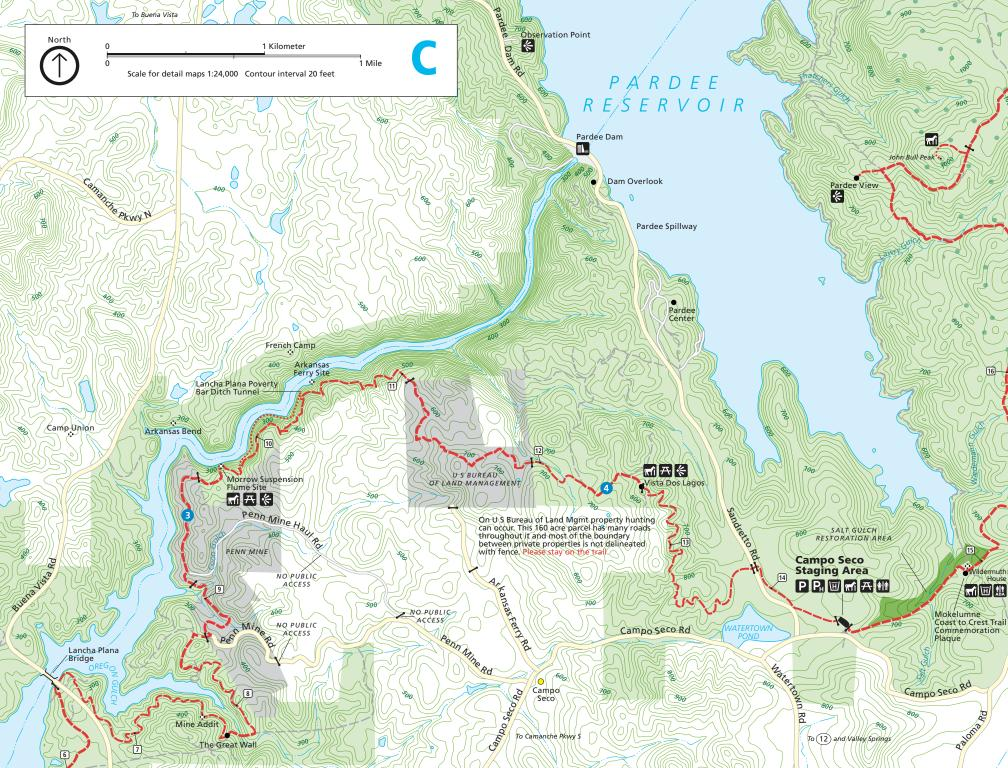
Map created by EBMUD Depts of: Graphic Design, Natural Resources, GIS and Public Information Map RT-04 • 02/20 • 5M

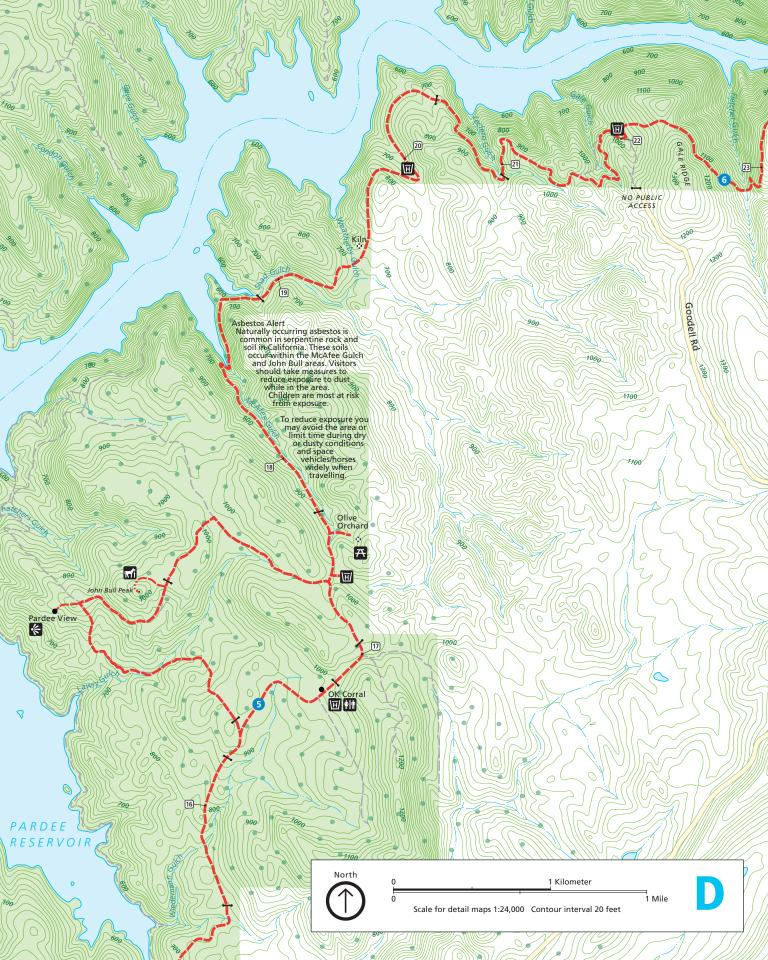


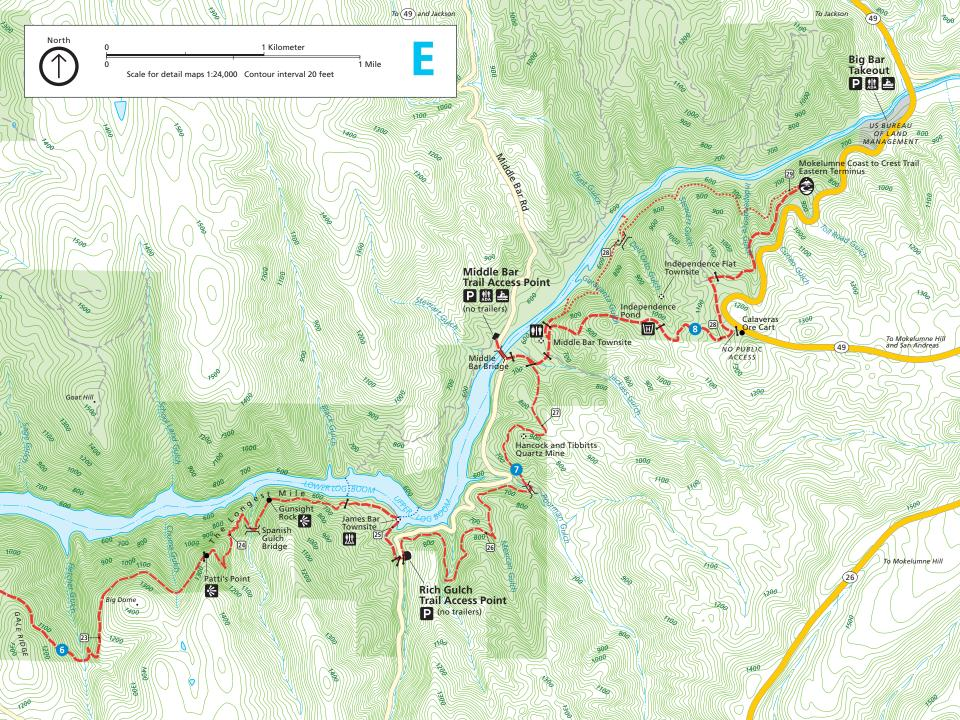


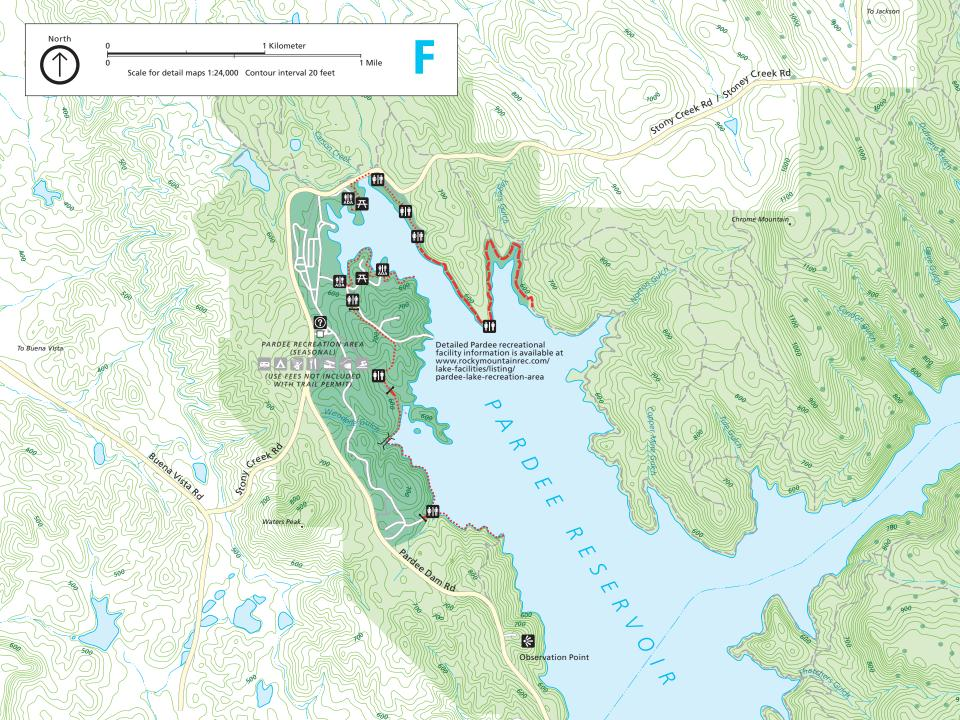












	TRAIL	ACCESS / SEGMENTS	<b>ROUND TRIP</b> (Dist / Avg time)	DESCRIPTION	For hiking tips and information on trail conditions, visit www	.EBMUD.cor	
MOK	Camanche South Shore Staging Area			Parking for cars and horse trailers. Potable and non-potable water. Restrooms. Access to the parking area is through the Camanche South Shore Recreation Leashed dogs are allowed on the narrow gauge trail, in and south of the Camanche South Shore Recreation Area.			
ELUMNI	1	Camanche South Shore Staging Area W to Western Terminus	4.8 mi / 2.5 hrs	EASY to MODERATE - Going west from the Camanche South Shore Staging Area, hikers can enjoy a wonderful oak savanna	experience as the trail meanders through open grassland dotted with blue and live oaks and majestic gray pines. Prolific stands of	spring wild into grassla	
MOKELUMNE COAST TO	2	Camanche South Shore Staging Area E to Cooks Mesa Trail Access Point	5.8 mi / 3 hrs	EASY to MODERATE - Going east from the Camanche South Shore Staging area to Cooks Mesa, this part of the trail traverses the	hills along Camanche Reservoir, with shaded stretches, beautiful lake views, and potable water at each end. A great choice for	year-round	
TO CREST TRAIL	Cooks Mesa Trail Access Point			Parking for cars. No trailers. Potable and non-potable water. Restrooms.			
	3	Cooks Mesa Trail Access Point E to west boundary of US Bureau of Land Management property	11.4 mi / 5.5 hrs	EASY to MODERATE - Head east along this shady trail for beautiful views and abundant history, including 49er mining camps, old ferry and bridge crossings and Native American sites. The trail crosses Penn Mine, where EBMUD restored environmentally damaged areas.	Stream flows may be colorful because of minerals in the water. Notice remnants of stone buildings and contemporary stream flow monitoring stations. Further east, the trail winds through heavy stands of oak and pine to Morrow Suspension Flume Site, with picnic	tables, hitc See stone a and bridge great views	
	Campo Seco Staging Area			Parking for cars and horse trailers. Non-potable water. Restrooms.			
	4	Campo Seco Staging Area W through US Bureau of Land Management (BLM) property	6.6 mi / 3.5 hrs	<b>MODERATE</b> - Enjoy excellent views on this trail, which begins in grasslands and passes Watertown Pond – a good birding site – before heading up to a forested ridge. On a clear day you'll see	Mt. Diablo to the West. Picnic tables, benches and a hitching post are available at Vista Dos Lagos. Heading west, the trail meaders through a mix of grasses, oaks and chaparral. Two ephermeral pools	bloom with trails and re regulations	
l	5	Campo Seco Staging Area E to the Kiln	10.0 mi / 5 hrs	<b>MODERATE</b> - Heading east, look for the habitat restoration at Salt Gulch and the historic Wildermuth homestead site. After crossing open oak woodland, the trail turns north and climbs to Lawry Flat, a wide bowl of open grassland. Here, the 2.4 mile John Bull	Loop Trail joins the MCCT offering an alternate route with some beautiful vistas of Pardee Reservoir, and returning to the MCCT 1 mile northeast. The nearby OK Corral remains a working livestock corral. Take a short detour to the Olive Orchard where 100-year-old	trees still b cross a shoi and a brush used by loc	
	Rich Gulch Trail Access Point			Parking for cars. No trailers. Accessible restrooms are nearby at James Bar Townsite.			
	6	Rich Gulch Trail Access Point W to the Kiln	11.6 mi / 6 hrs	EASY - Going west, the first 0.25 miles is gentle, offering a near- level walk and opportunities for most anyone to enjoy nature. There is a bench and accessible restroom are at the overlook.	<b>STRENUOUS</b> - James Bar to Patti's Point is a rugged and beautiful section which required intensive stone work to build. Though steep, this beautiful trail is perched along the river canyon and boasts	exceptiona displays. <b>M</b> shoulder of	
	0	Rich Gulch Trail Access Point E to Middle Bar Trail Access Point	4.2 mi / 2.5 hrs	MODERATE - Heading east, the trail meanders through a beautiful and rich historic area as it snakes through oak woodland. Poor Man's Gulch Bridge is a steel bridge installed in 2009. Shaded	slopes east of the bridge make summer hikes more enjoyable. The current Middle Bar Bridge (1912) is the latest incarnation of the	river crossi constructed	
	Middle Bar Trail Access Point			Parking for cars. No trailers. Accessible restrooms. In addition to trail access, there is a takeout to provide a safe removal point for rafts, kayaks or canoes			
	8	Middle Bar Trail Access Point E to Eastern Terminus	4 mi / 2 hrs	EASY to MODERATE - This section offers a 3.8-mile loop. The area is full of 49er history, offers lovely scenery, and provides a more	intimate experience with the Mokelumne River, especially on the narrow portion of the loop. The narrow section of trail is	pedestrian	
CHINA	China Gulch Staging Area			Parking for cars and horse trailers. Non-potable water. Restrooms. Parking and potable water available at the Camanche North Shore Recreation Area.			
NA GULCH	9	China Gulch Staging Area E to Eastern Terminus	9.8 mi / 5 hrs	EASY to MODERATE - This trail has lake views from high points and ends with a pleasant amble through oak savannah and open, rolling country. A 3-mile loop is available along East Cove.	A portion of this narrow trail follows an old water canal. As the trail heads south near the shoreline, there are views of Horse Island. Beyond the loop, the trail passses Little China Gulch and China	Gulch, once are the last home to ne	

om/recreation
---------------

ntion	Area	main	gate.
-------	------	------	-------

vildflowers can be seen as the plant community transitions ssland.

ınd hiking.

itching posts, and spectacular views of the river canyon.

ne abutments from an old water flume across the canyon lge remnants downstream. The north fork of the trail offers ews and follows the Lancha Plana and Poverty Bar ditch.

vith unique flowers in spring. You'll find many informal d roads on the BLM section; please note BLM land use ons.

l bear fruit. Next, descend toward Pardee Reservoir and hort belt of serpentine soil (naturally occurring asbestos) rushy landscape. A good turnaround point is the kiln, likely local homesteaders to manufacture cement.

nal views. You'll also see spectacular springtime wildflower MODERATE to STRENUOUS - Continuing along the upper r of the canyon, the trail feels remote and wild.

ssing; between 1851 and 1911, three other bridges were ted and lost.

oes from the Mokelumne River. an only.

nce home to Miwok Indians. Further east, piles of earth last remnants of the gold rush town of Lancha Plana, once nearly 1,000 residents.