## Sunnyside Pumping Plant

Figures 3.3-SUNPP-1 to 3.3-SUNPP-5





SOURCE: Environmental Vision

→ Simulation Viewpoint


1 → Photo Viewpoint



SS1. Looking northeast from Proposed Sunnyside Pumping Plant entry road



SS2. Looking southeast from Happy Valley Road



SS3. Looking southeast from Happy Valley Road at entry road\*



SS4. Looking southwest from Happy Valley Road

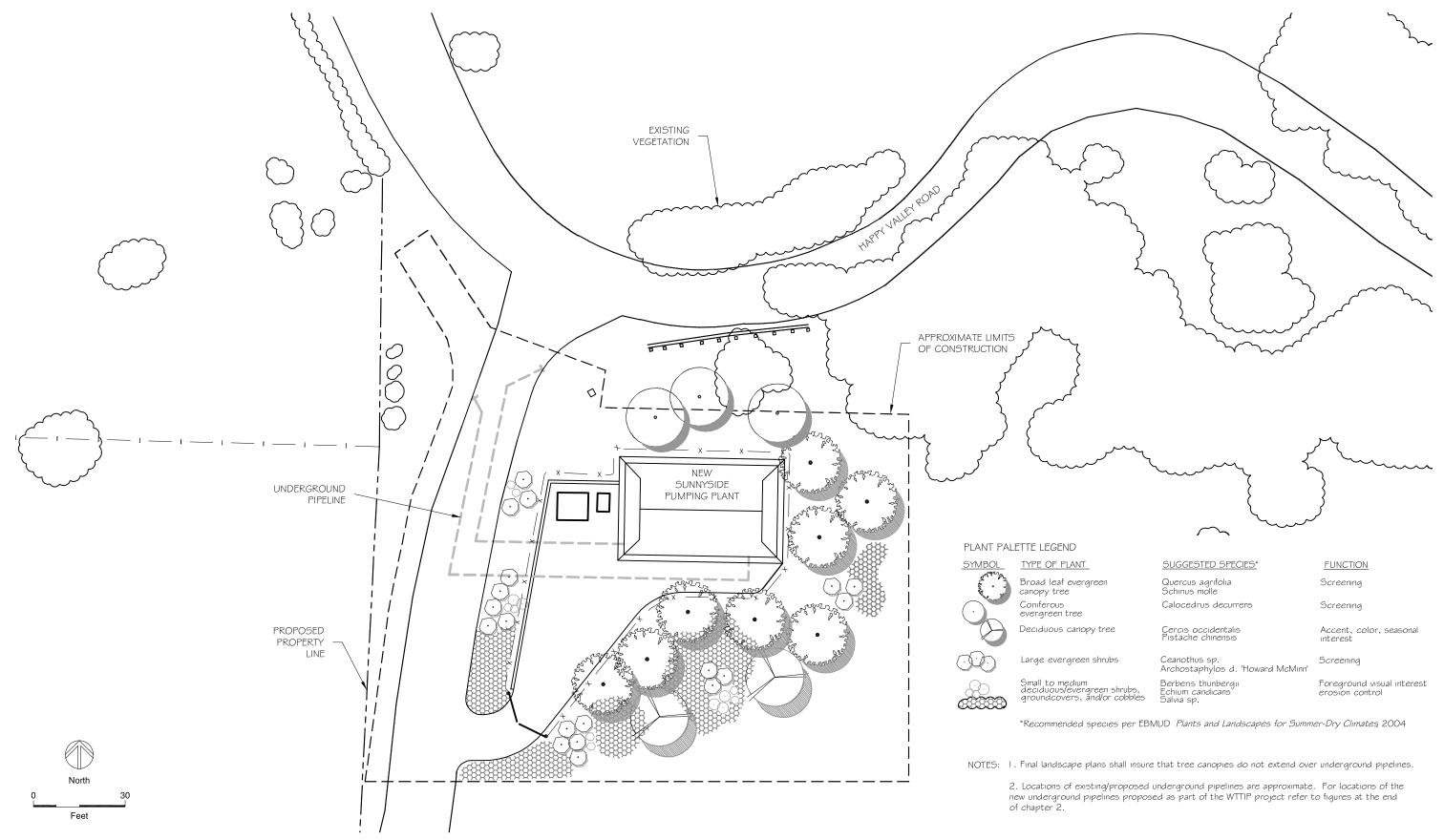
\*Simulation Photo

For Viewpoint Locations Refer to: Figure 3.3-SUNPP-1

SOURCE: Environmental Vision

- EBMUD Water Treatment and Transmission Improvements Program . 204369

Figure 3.3-SUNPP-2
Photographs of Sunnyside Pumping Plant Site and Surroundings



SOURCE: Environmental Vision

EBMUD Water Treatment and Transmission Improvements Program . 204369



Existing View looking southeast from Happy Valley Road at Proposed Sunnyside Pumping Plant entry road



Visual Simulation of Proposed Improvements without landscaping

SOURCE: Michael Willis Architects



Existing View looking southeast from Happy Valley Road at Proposed Sunnyside Pumping Plant entry road



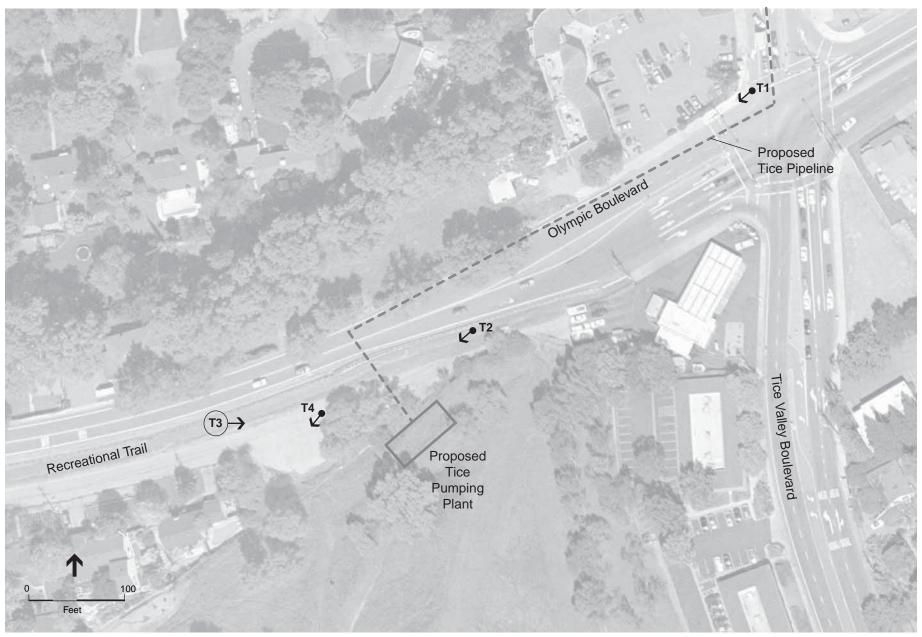
Visual Simulation of Proposed Improvements with landscaping at 5 years maturity

For Viewpoint Location Refer to: Figure 3.3-SUNPP-1

## Tice Pumping Plant

Figures 3.3-TICEPP-1 to 3.3-TICEPP-5





SOURCE: Environmental Vision

1 → Photo Viewpoint

→ Simulation Viewpoint

EBMUD Water Treatment and Transmission Improvements Program . 204369

Figure 3.3-TICEPP-1

Location of Photo Viewpoints - Tice Pumping Plant Site



T1. Looking southwest from Olympic Boulevard at Tice Valley Boulevard



T2. Looking southwest from Recreational Trail



T3. Looking east from Recreational Trail \*

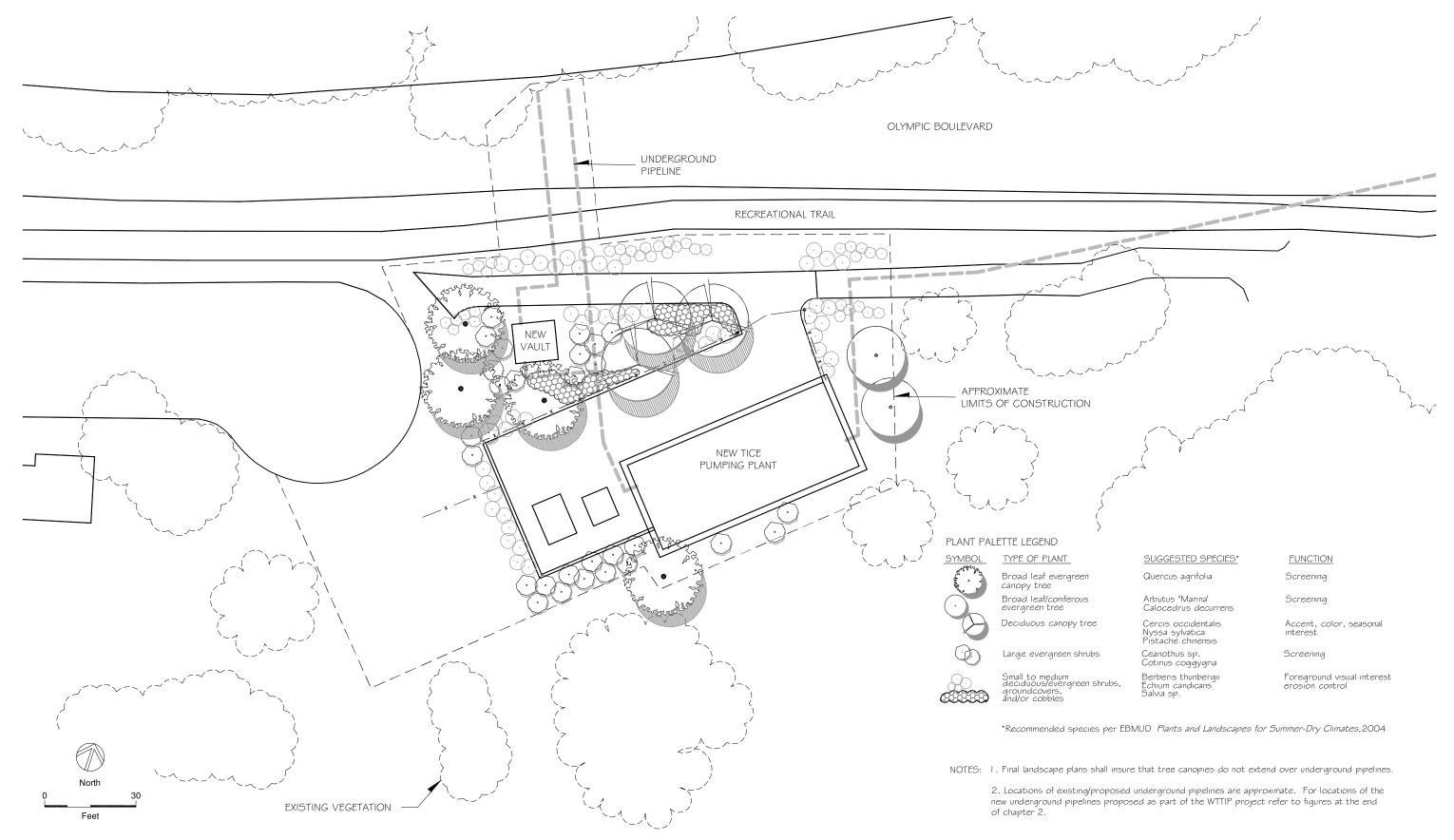


T4. Looking southwest toward adjacent homes

SOURCE: Environmental Vision \*Simulation Photo
For Viewpoint Locations Refer to: Figure 3.3-TICEPP-1

- EBMUD Water Treatment and Transmission Improvements Program . 204369

Figure 3.3-TICEPP-2
Photographs of Tice Pumping Plant Site and Surroundings



EBMUD Water Treatment and Transmission Improvements Program . 204369



Existing View looking east from Recreational Trail



Visual Simulation of Proposed Improvements without landscaping

For Viewpoint Location Refer to: Figure 3.3-TICEPP-1



Existing View looking east from Recreational Trail



Visual Simulation of Proposed Improvements with landscaping at 5 years maturity

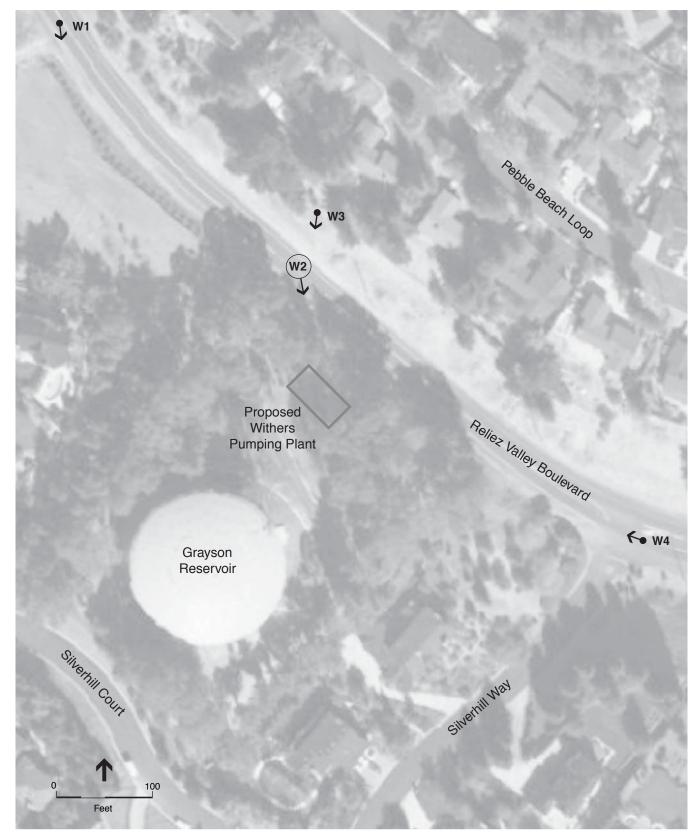
For Viewpoint Location Refer to: Figure 3.3-TICEPP-1

SOURCE: Environmental Vision

## Withers Pumping Plant

Figures 3.3-WITHPP-1 to 3.3-WITHPP-5





1 → Photo Viewpoint 3 → Simulation Viewpoint




W1. Looking southeast from Reliez Valley Boulevard



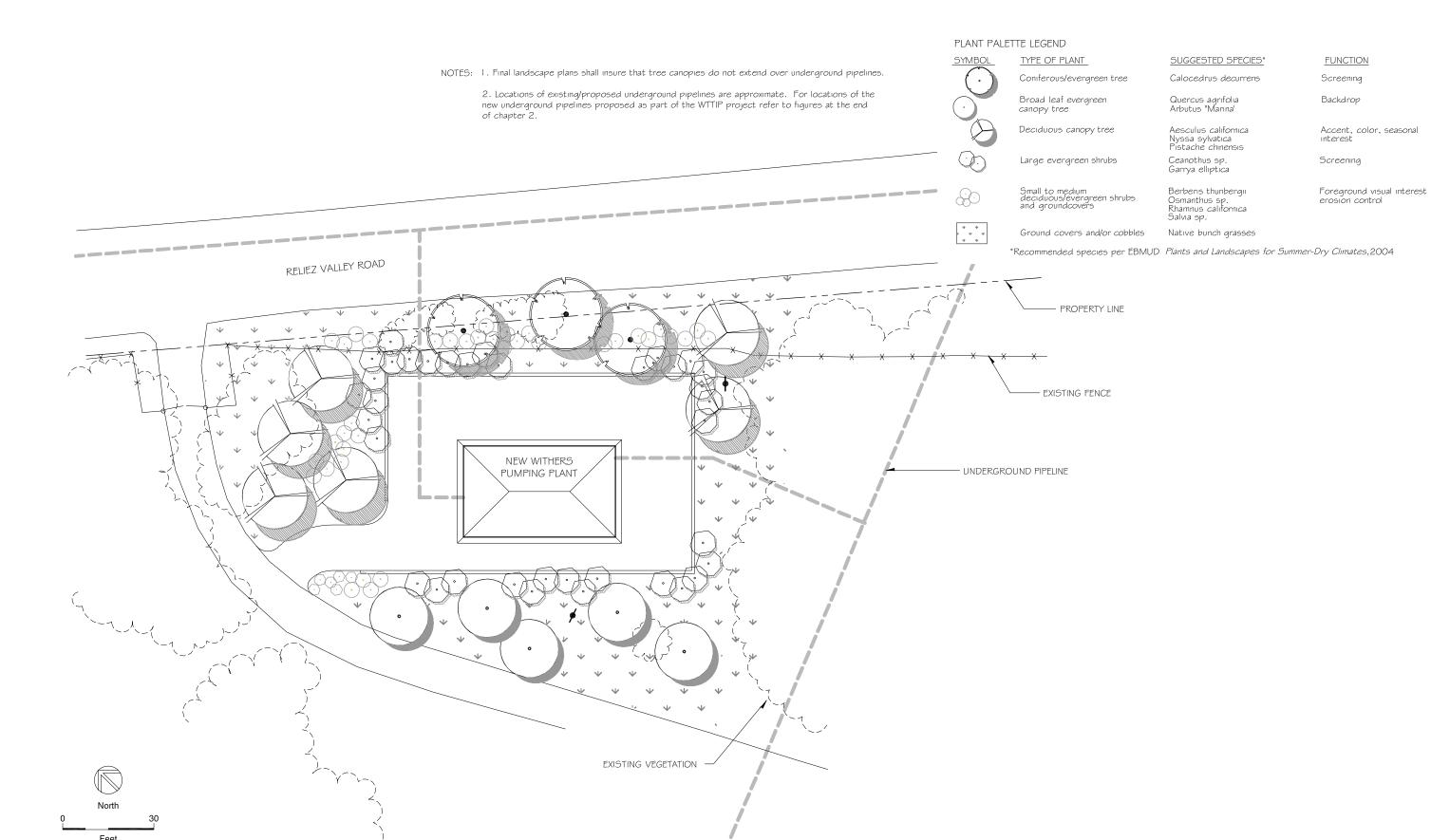
W2. Looking southeast from Reliez Valley Boulevard at entry road\*



W3. Looking south from Reliez Valley Boulevard embankment



W4. Looking northwest from Reliez Valley Boulevard at Silverhill Way



EBMUD Water Treatment and Transmission Improvements Program . 204369



Existing View looking southeast from Reliez Valley Boulevard at entry road




Visual Simulation of Proposed Improvements without landscaping

For Viewpoint Location Refer to: Figure 3.3-WITHPP-1



Existing View looking southeast from Reliez Valley Boulevard at entry road



Visual Simulation of Proposed Improvements with landscaping at 5 years maturity

For Viewpoint Location Refer to: Figure 3.3-WITHPP-1