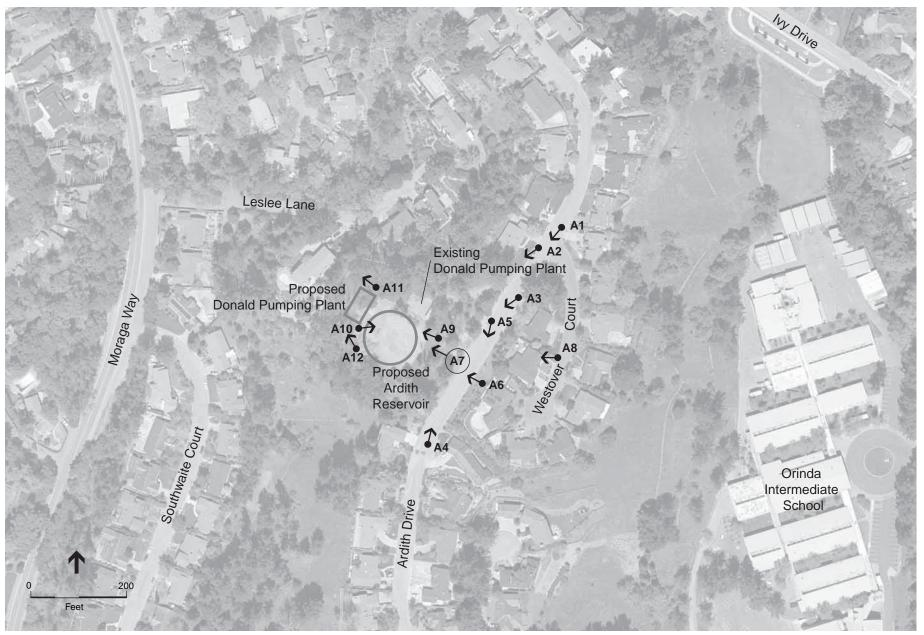
# Ardith Reservoir and Donald Pumping Plant

Figures 3.3-ARRES-1 to 3.3-ARRES-7





SOURCE: Environmental Vision

1 

Photo Viewpoint

3 → Simulation Viewpoint

EBMUD Water Treatment and Transmission Improvements Program . 204369

Figure 3.3-ARRES-1

Location of Photo Viewpoints - Donald Pumping Plant and Ardith Reservoir Sites



A1. Looking southwest from Ardith Drive north of Westover Court



A2. Looking southwest from Ardith Drive at Westover Court




A3. Looking southwest from Ardith Drive south of Westover Court



A4. Looking north from Ardith Drive

- EBMUD Water Treatment and Transmission Improvements Program . 204369

Figure 3.3-ARRES-2
Photographs of Donald Pumping Plant and
Ardith Reservoir Site and Surroundings



A5. Looking south from Ardith Drive toward Westover Court Residences



A6. Looking west from Ardith Drive embankment



A7. Ardith Reservoir Site looking west from Ardith Drive\*



A8. Looking west from Westover Court

SOURCE: Environmental Vision \*Simulation Photo
For Viewpoint Locations Refer to: Figure 3.3-ARRES-1

- EBMUD Water Treatment and Transmission Improvements Program . 204369

Figure 3.3-ARRES-3
Photographs of Donald Pumping Plant and
Ardith Reservoir Site and Surroundings



A9. Looking west at the Ardith Reservoir Site



A10. Looking east at the Ardith Reservoir Site



A11. Looking northwest at the Ardith Reservoir Site



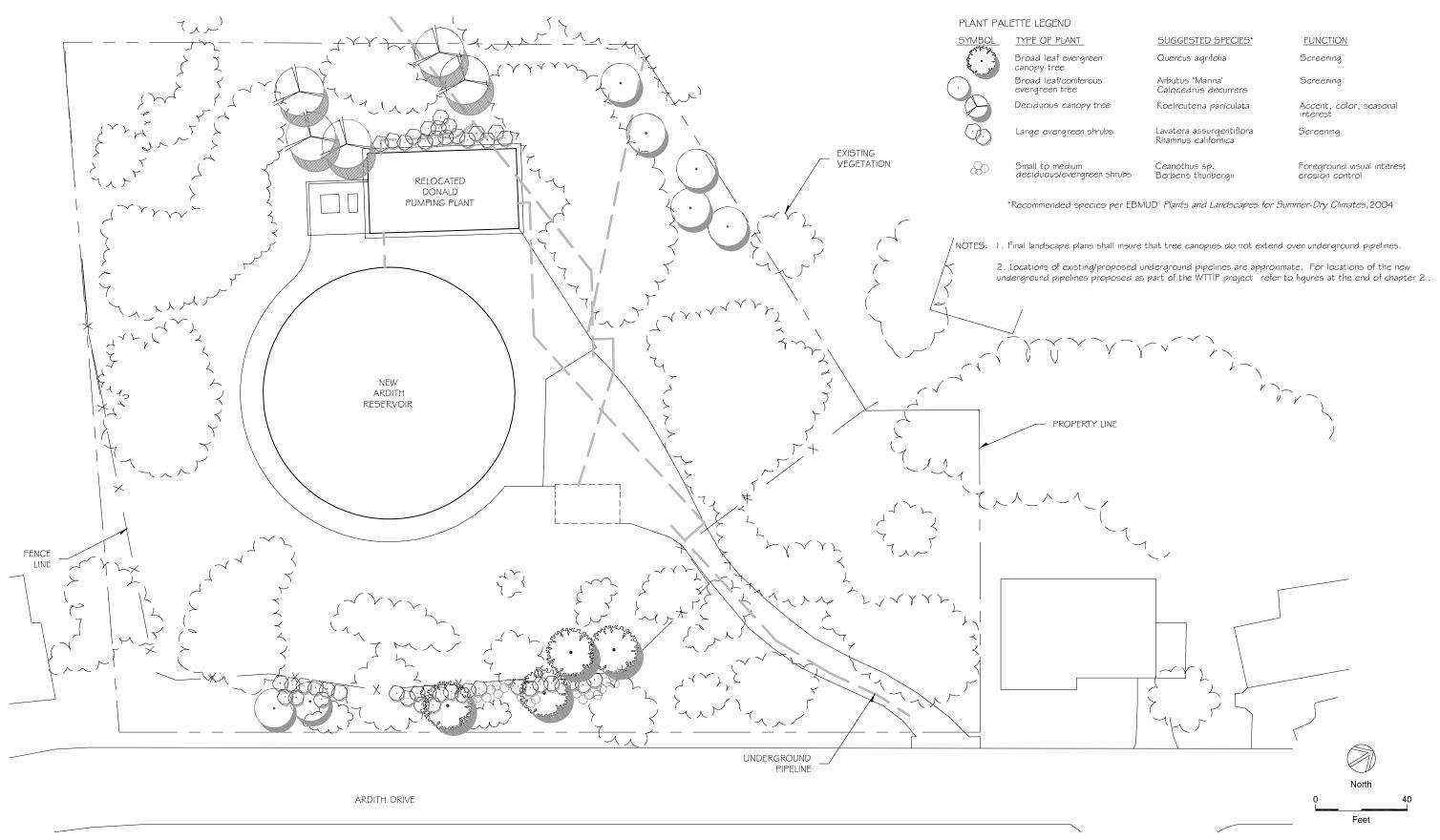
A12. Looking northwest at the Ardith Reservoir Site

SOURCE: Environmental Vision

For Viewpoint Locations Refer to: Figure 3.3-ARRES-1

- EBMUD Water Treatment and Transmission Improvements Program . 204369

Figure 3.3-ARRES-4
Photographs of Donald Pumping Plant and
Ardith Reservoir Site and Surroundings





Existing View looking west from Ardith Drive



Visual Simulation of Proposed Improvements without landscaping

For Viewpoint Location Refer to: Figure 3.3-ARRRES-1 EBMUD Water Treatment and Transmission Improvements Program . 204369



Existing View looking west from Ardith Drive



Visual Simulation of Proposed Improvements with landscaping at 5 years maturity

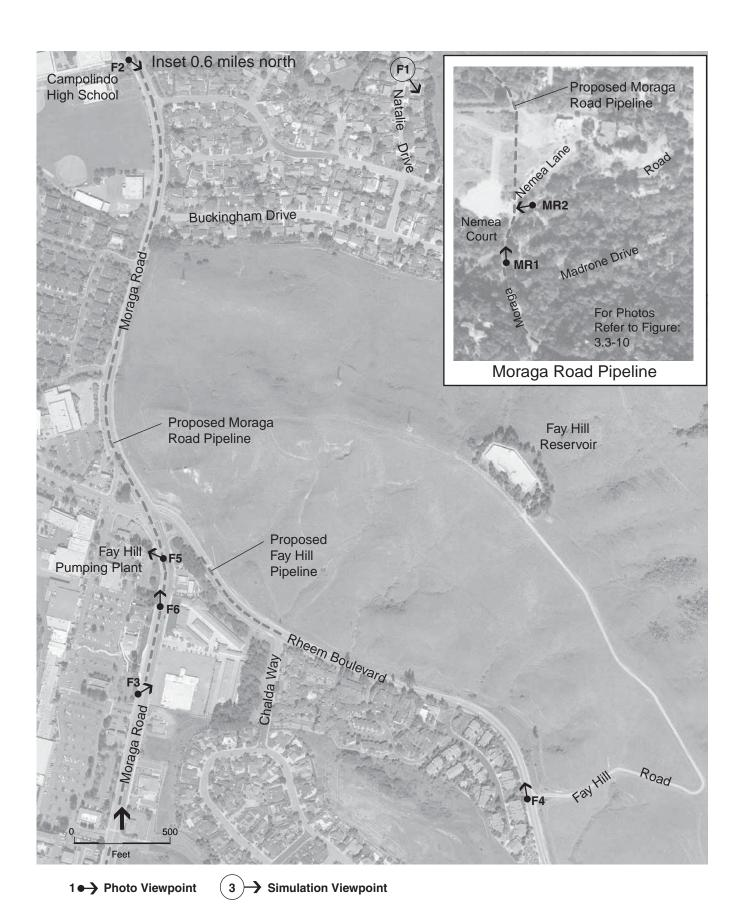
For Viewpoint Location Refer to: Figure 3.3-ARRES-1

EBMUD Water Treatment and Transmission Improvements Program . 204369

# Fay Hill Reservoir

Figures 3.3-FHRES-1 to 3.3-FHRES-3







F1. Looking south from Natalie Drive \*



F2. Looking southeast from Moraga Road near Campolindo High School



F3. Looking northeast from Moraga Road south of Rheem Boulevard




F4. Looking north from Rheem Boulevard at Fay Hill Road


SOURCE: Environmental Vision \*Simulation Photo
For Viewpoint Locations Refer to: Figure 3.3-FHRES-1

EBMUD Water Treatment and Transmission Improvements Program . 204369

Figure 3.3-FHRES-2
Photographs of Fay Hill Reservoir Site and Surroundings



Existing View looking south from Natalie Drive



Visual Simulation of Proposed Improvements (Note subtle change: minor tree thinning and new tank less visible on ridge)

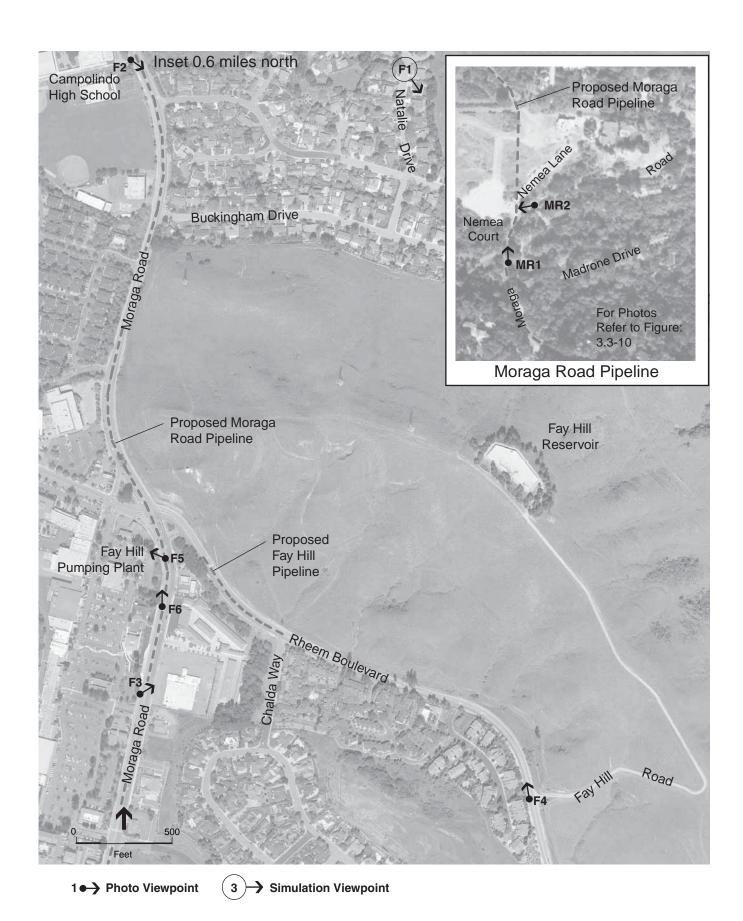
For Viewpoint Location Refer to: Figure 3.3-FHRES-1

EBMUD Water Treatment and Transmission Improvements Program . 204369

## Fay Hill Pumping Plant and Moraga Road Pipeline Alignment

Figures 3.3-FHPP/MORPL-1 to 3.3-FHPP/MORPL-2







F5. Fay Hill Pumping Plant looking northwest from Moraga Road near Rheem Boulevard



MR1. Looking north from Moraga Road at Madrone Drive



F6. Fay Hill Pumping Plant looking north from Moraga Road



MR2. Looking southwest from Moraga Road at Nemea Lane

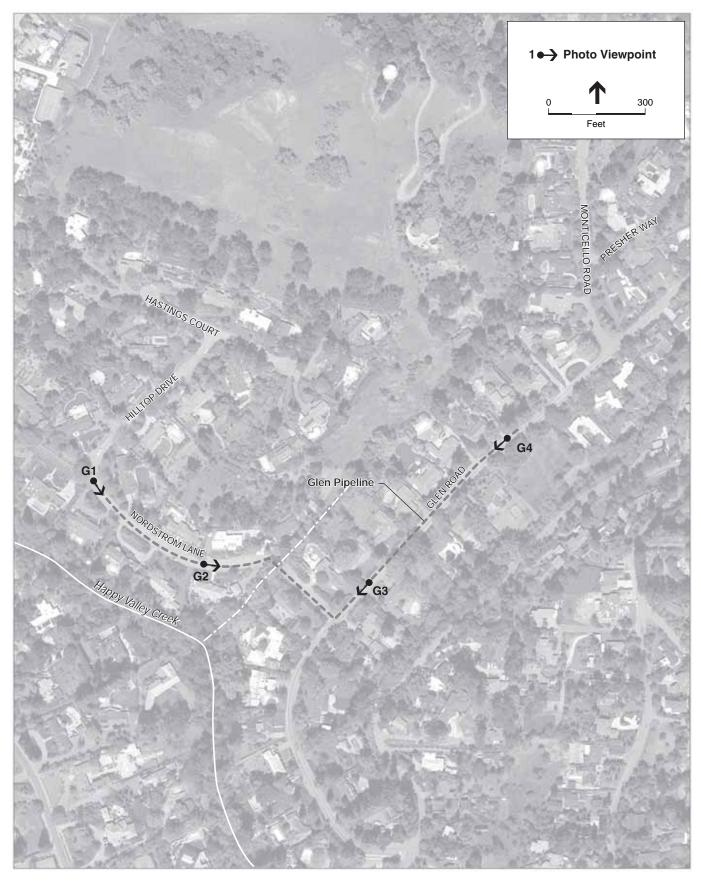
- EBMUD Water Treatment and Transmission Improvements Program . 204369

Figure 3.3-FHPP/MORPL-2
Photographs of Fay Hill Pumping Plant Site and
Surroundings and Moraga Road Pipeline Alignment

# Glen Pipeline

Figures 3.3-GLENPL-1 to 3.3-GLENPL-2





EBMUD Water Treatment and Transmission Improvements Program . 204369

Figure 3.3-GLENPL-1

Location of Photo Viewpoints - Glen Pipeline Alignment



G1. Looking southeast from Nordstrom Lane near Hilltop Drive



G3. Looking southwest towards the intersection of Glen Road and Nordstrom Lane



G2. Looking east along Nordstrom Lane



G4. Looking southwest along Glen Road

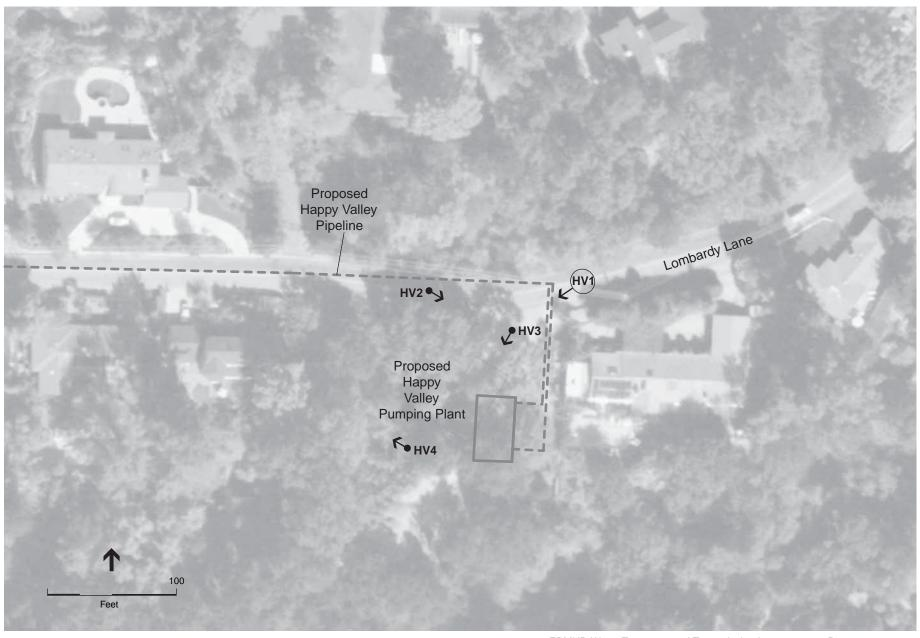
EBMUD Water Treatment and Transmission Improvements Program . 204369

Figure 3.3-GLENPL-2
Photographs of Glen Pipeline Alignment

### Happy Valley Pumping Plant

Figures 3.3-HVPP-1 to 3.3-HVPP-5





SOURCE: Environmental Vision

3 -> Simulation Viewpoint

1 → Photo Viewpoint

EBMUD Water Treatment and Transmission Improvements Program . 204369



HV1. Looking southwest from Lombardy Lane\*



HV2. Looking southeast from Lombardy Lane



HV3. Looking southwest from north edge of proposed Pumping Plant site

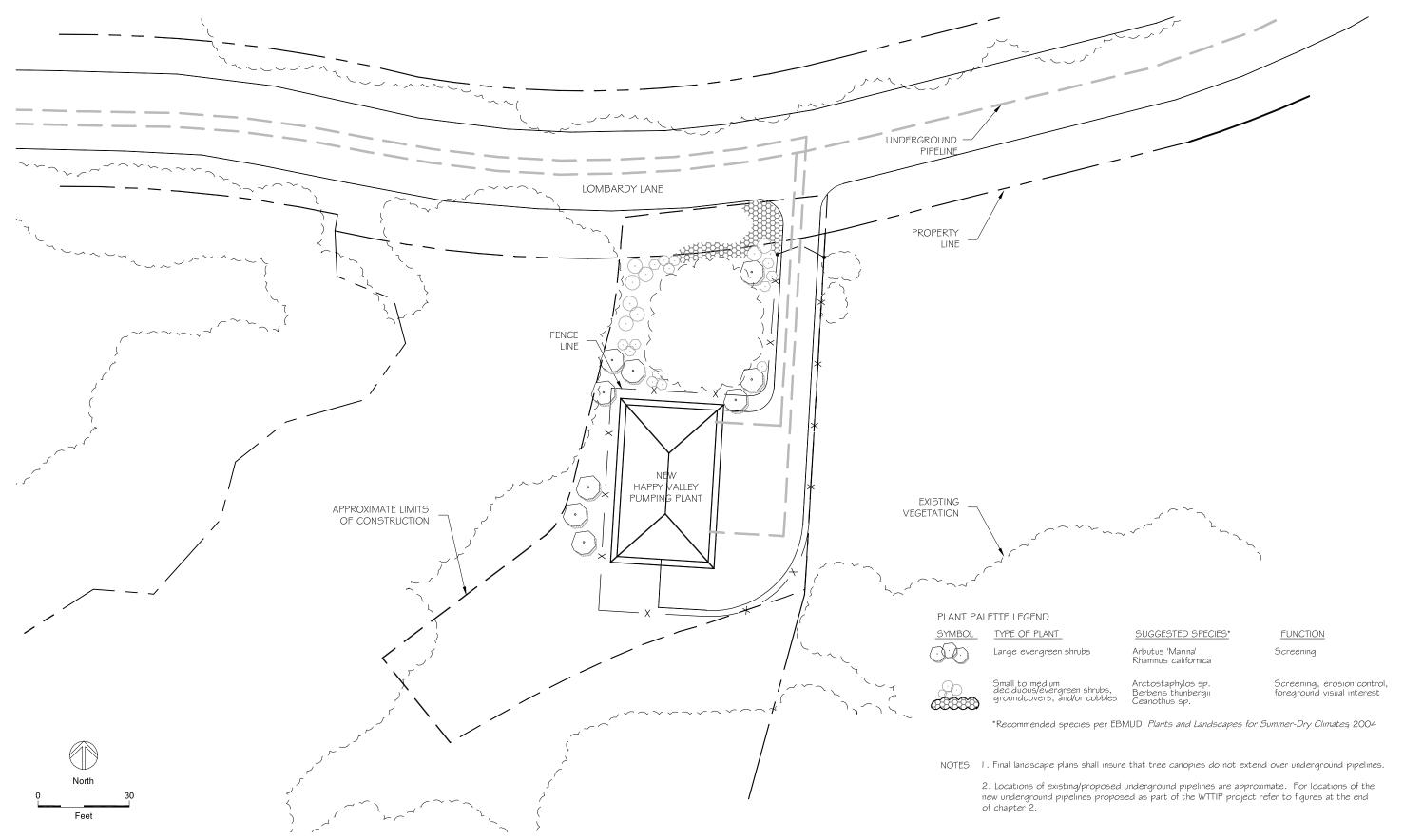


HV4. Looking northwest toward adjacent home

SOURCE: Environmental Vision \*Simulation Photo
For Viewpoint Locations Refer to: Figure 3.3-HVPP-1

EBMUD Water Treatment and Transmission Improvements Program . 204369

Figure 3.3-HVPP-2
Photographs of Happy Valley Pumping Plant Site and Surroundings



- EBMUD Water Treatment and Transmission Improvements Program . 204369



Existing View looking southwest from Lombardy Lane



Visual Simulation of Proposed Improvements without landscaping

For Viewpoint Location Refer to: Figure 3.3-HVPP-1



Existing View looking southwest from Lombardy Lane



Visual Simulation of Proposed Improvements with landscaping at 5 years maturity

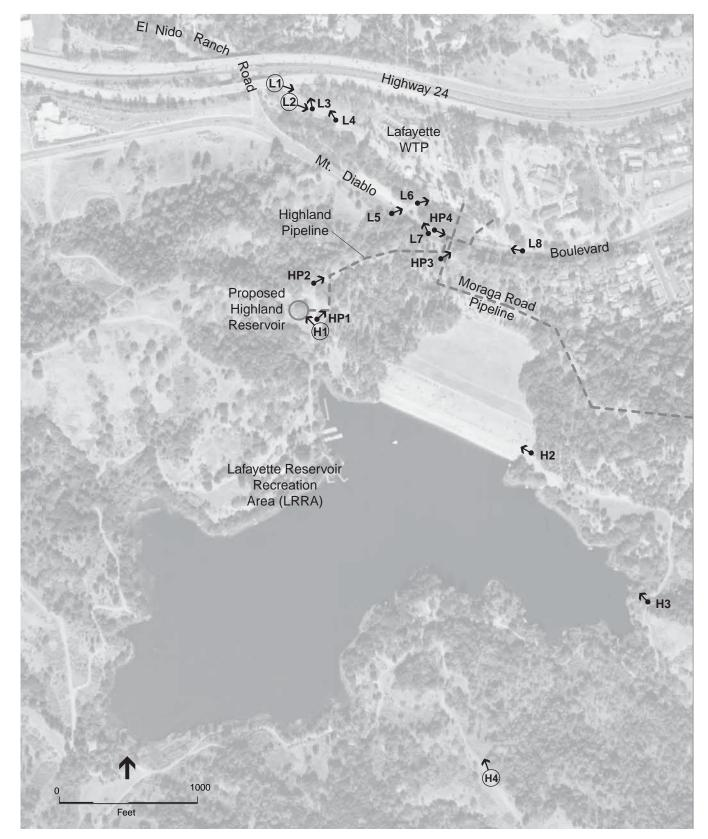
SOURCE: Michael Willis Architects

For Viewpoint Location Refer to: Figure 3.3-HVPP-1

#### Highland Reservoir and Pipeline

Figures 3.3-HIGHRES-1 to 3.3-HIGHRES-8





1 → Photo Viewpoint 3 → Simulation Viewpoint



H1. Looking northwest from Lafayette Reservoir Recreation Area Rim Trail \*



H2. Looking northwest across Lafayette Reservoir Dam



H3. Looking northwest from Lafayette Reservoir Recreation Area perimeter trail





H4. Looking northwest from Lafayette Reservoir Recreation Area Big Oak Trail \*

- EBMUD Water Treatment and Transmission Improvements Program . 204369

Figure 3.3-HIGHRES-2
Photographs of Highland Reservoir Site and Surroundings



HP1. Looking northeast from Lafayette Reservoir Recreation Area Rim Trail



HP2. Looking northeast near Lafayette Reservoir Recreation Area Rim Trail



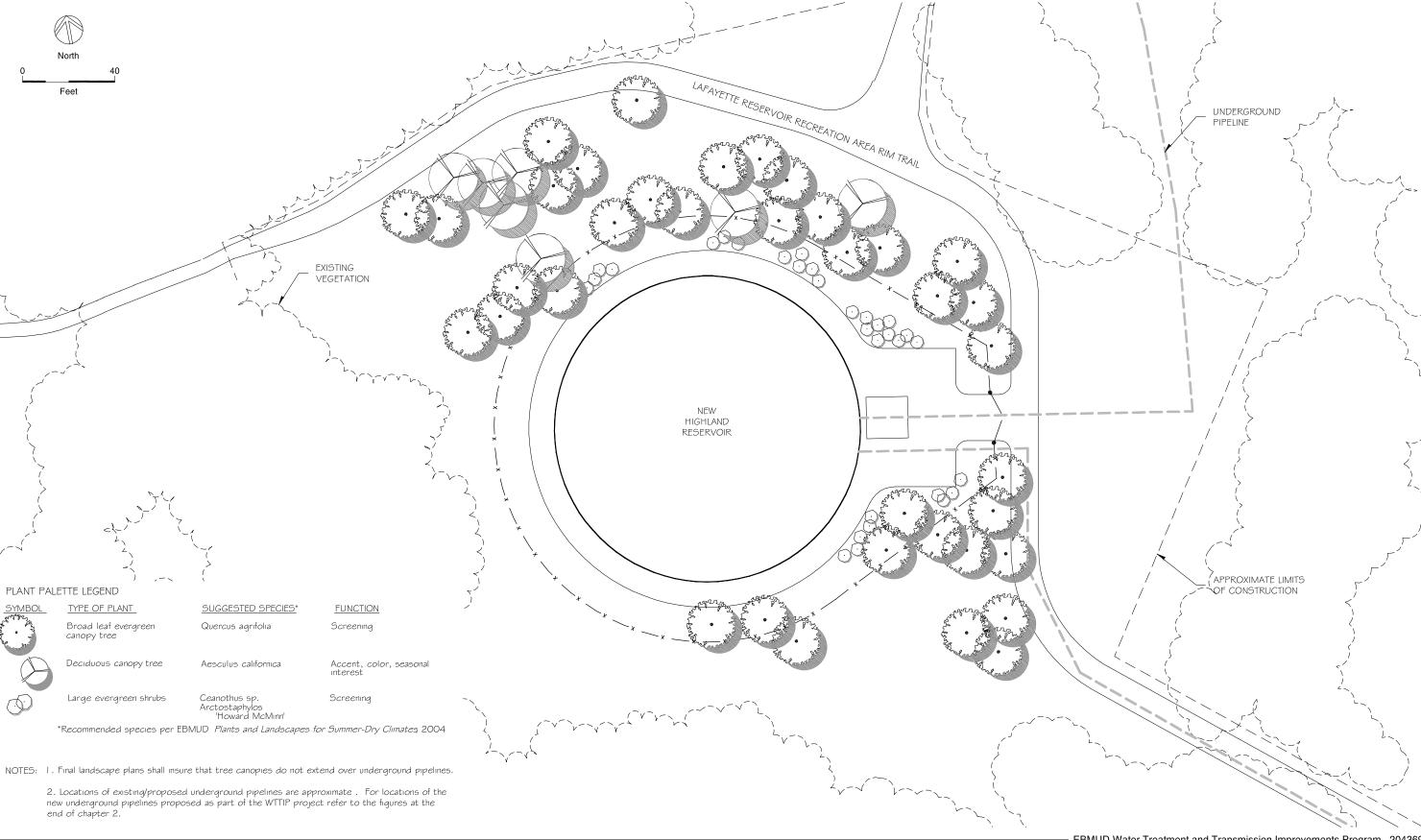
HP3. Looking northeast from trail near Lafayette Reservoir Recreation Area entrance



HP4. Looking southeast from Mount Diablo Boulevard at Lafayette Reservoir Recreation Area entrance
EBMUD Water Treatment and Transmission Improvements Program . 204369

SOURCE: Environmental Vision For Viewpoint Locations Refer to: Figure 3.3-HIGHRES-1

Figure 3.3-HIGHRES-3 Photographs of Highland Pipeline Alignments





Existing View looking northwest from Rim Trail



Visual Simulation of Proposed Improvements without landscaping



Existing View looking northwest from Rim Trail



Visual Simulation of Proposed Improvements with landscaping at 5 years maturity

For Viewpoint Location Refer to: Figure 3.3-HIGHRES-1



Existing View looking northwest from Big Oak Trail




Visual Simulation of Proposed Improvements without landscaping

For Viewpoint Location Refer to: Figure 3.3-HIGHRES-1

EBMUD Water Treatment and Transmission Improvements Program . 204369



Existing View looking northwest from Big Oak Trail



Visual Simulation of Proposed Improvements with landscaping at 5 years maturity

For Viewpoint Location Refer to: Figure 3.3-HIGHRES-1

 ${\sf EBMUD}\ {\sf Water}\ {\sf Treatment}\ {\sf and}\ {\sf Transmission}\ {\sf Improvements}\ {\sf Program}\ .\ {\sf 204369}$ 

Figure 3.3-HIGHRES-8

Visual Simulation with Landscaping – Highland Reservoir Site from Big Oak Trail

# Moraga Reservoir

Figures 3.3-MORRES-1 to 3.3-MORRES-2





SOURCE: Environmental Vision



M1. Looking north from Draeger Drive at Fernwood Drive



M2. Looking east from Draeger Drive at Claudia Court



M3. Looking southeast from Claudia Court