

# EBMUD Landscape Advisory Committee General Meeting

**Panel Discussion:** 

**Decorative Lawn/Non-Functional Turf Watering Ban (AB 1572)** 

Kristin.Bowman@ebmud.com
EBMUD Water Conservation Program Manager
January 22, 2024

#### **Announcements**



#### Save the Date

- February 29, 9-12 Valley Water Landscape Summit 2024 in San Jose (hybrid)
- March 13, 9-12 Allied Landscape Water Use Symposium in Fremont
- Qualified Water Efficient Landscaper Training (online/free)
   March 11-March 14 and March 18-March 21 (8am-10:30am)
- April 4 Water Conservation Showcase in San Ramon (hybrid free)
- April 29 Ruth Bancroft Garden Tour
- May 4 and May 5 Bring Back the Natives Garden Tour

**Gardens at Heather Farm Climate Discovery Garden** – Open **Lafayette Reservoir Demonstration Garden** 

**Landscape Rebates** – lawn to low water, regenerative landscapes

- Standard \$1.00/sq. ft.; Super \$2.00/sq. ft; Median Strip \$2.00/sq. ft.
- **New** Up to \$20,000 for commercial properties
- **New -** Irrigation Flow Sensor rebate up to \$250
- Landscape Design Assistance Program completed 1st year

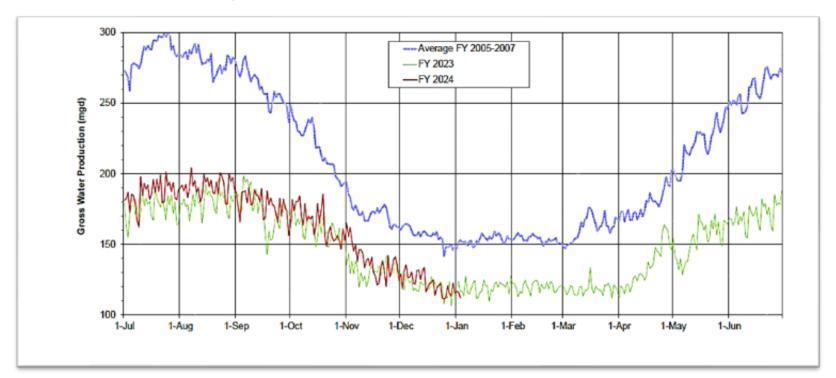
Water Use Classification of Landscape Species (<u>WUCOLS</u>) – looking for industry professional to review updates



#### **EBMUD Water Supply Update**



- Storage: 81% full; 111% percent of average
- Precipitation levels: Mokelumne River Watershed 75% of average; Local 67%
- Gross Productions Level: 4% uptick from 2023
- All irrigation off in the winter; Statewide drought emergency (2022) still in place through June 2024
  - prohibits irrigating commercial non-functional turf with drinking water
- Irrigation only accounts: water budget reports



#### **Conversation on Decorative Lawn/NFT Panelists**



Krista Guerrero, Metropolitan Water District of Southern California, Resource Specialist

Background of the law; non-functional vs functional lawn; phased approach;
 GIS demonstration; multiplier effect study

Erin Smith, City of Alameda Public Works Director

 Long-term planning City of Alameda's decorative lawn conversions; community input; cost and maintenance considerations

Julie Saare-Edmonds, Department of Water Resources, Senior Environmental Specialist

AB 1572 and the Model Water Efficient Landscape Ordinance (MWELO)

Karina Herrera, State Water Resources Control Board, Senior Environmental Scientist

Considerations for reporting and enforcement; AB 1572 and the Long-Term Framework (Utilities)



**EBMUD Landscape Advisory Committee Meeting** 

# Non-Functional Turf (NFT) Conversion

Krista Guerrero January 22, 2024

#### Addressing Non-Functional Turf

# Metropolitan Water District Efforts: Colorado River

- MWD signed a MOU on August 24, 2022
- Signatories promise to:
  - Introduce a program to reduce the quantity of non-functional turf grass by 30% through replacement with drought and climate-resilient landscaping, while maintaining vital urban landscapes and tree canopies that benefit our communities, wildlife, and the environment.
- MWD Board Resolution encouraging municipalities to ban irrigation of NFT with potable water.

# Non-Functional Watering Ban AB 1572

- Bans irrigation of NFT with potable water on CII properties
  - Excludes cemeteries and multi-family housing
  - Includes schools, HOAs, institutional, industrial, and common interest developments
  - Exception made for tree health
- NFT is defined as any turf that is "not functional"
- Functional turf is defined as turf located in a recreational use area or community gathering space.


January 22, 2024 EBMUD Slide 8

#### Non-Functional Turf on Public Property









## NFT Commercial Property









## NFT on Homeowner Association Property

#### Non-Functional Turf on School Property







January 22, 2024 Slide 1

#### AB1572 Timeline and Enforcement

- Timeline for compliance with ban
  - January 2027 public properties (excluding disadvantage communities)
  - January 2028 commercial properties
  - January 2029 homeowner association and similar common areas
  - January 2031 (or when funding is available) public properties located in disadvantage communities
- June 30, 2030 self-certification of compliance for all CII Properties (commercial, industrial, institutional, municipal properties over 5,000 square feet of irrigated area)
- Enforced by State Water Resources Control Board and local agencies

## Metropolitan's Turf Dashboard

# Finding Metropolitan's NFT:

#### The land cover dashboard

- Partnered with PlanetScape AI to:
  - provide a baseline of NFT in Metropolitan's service area
     + estimates by member agency
  - provide the ability to visualize and analyze the amount of NFT in each member agency's service area using an interactive dashboard



#### The Turf Dashboard

#### Land use processing

 Standardized land use codes from multiple sources into 17 common classes

Source #1 Land Use Classes	Standardized Class	
	Education	
Junior College	Education	
Junior High School	Education	
	Education	
School District Office	Education	

 User can define NFT by selecting desired classes default is (industrial + commercial + utility + facilities + general office)

#### The Turf Dashboard

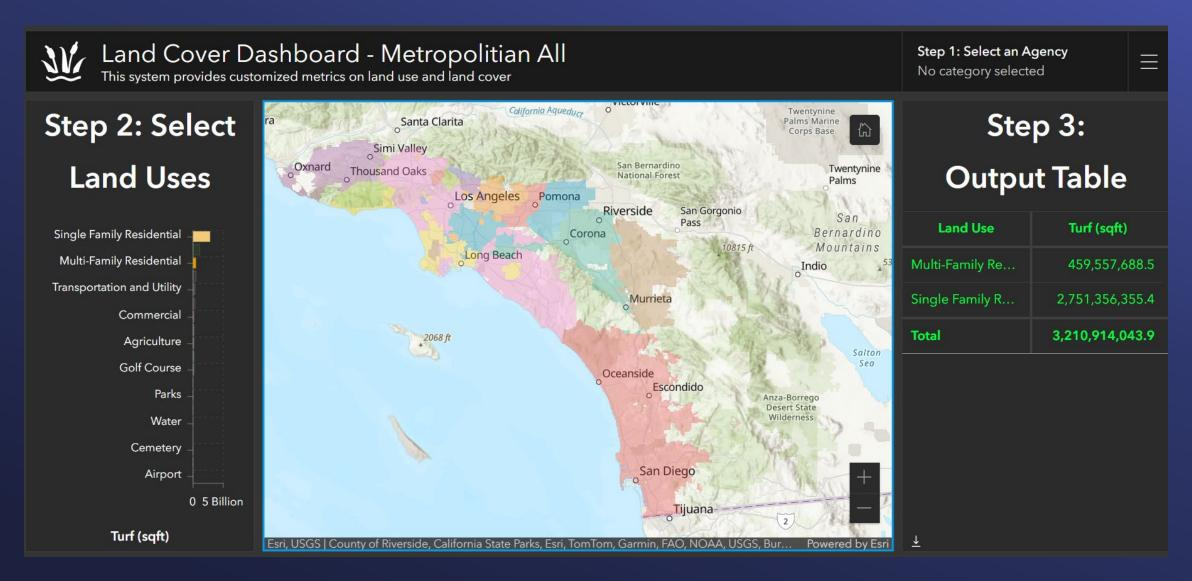
#### Imagery processing

- USDA National Agricultural Imagery Program (NAIP) imagery
- Imagery classified using the California Irrigable Landscape Algorithm (CILA) in categories 'Turf', 'Bushes/Trees' or 'Impervious/Misc'



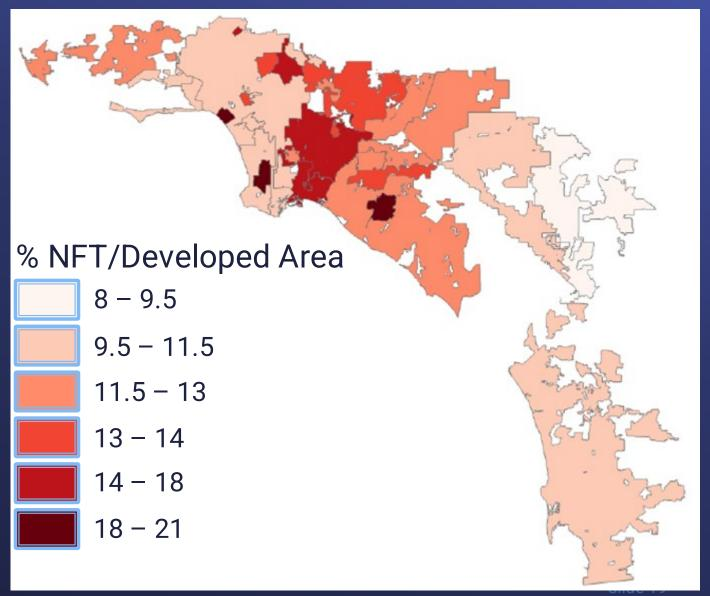
January 22, 2024

#### The Turf Dashboard



Quantifying Metropolitan's NFT

- 1.2 billion sq ft of NFT
- 13% of turf in the developed service area



## GIS platform live demonstration

#### Metropolitan's Multiplier Effect Study

#### Los Angeles County Ventura West Hills County Glendale Rancho Bernardino Thousand Oaks Van Nuys Cucamonga Monrovia County West Lake Eagle Rock Claremont Village Inglewood La Mirada Cal Heights Garden Grove Anaheim Valle Vista Riverside Orange County Lake Elsinore County Mission Viejo **Deer Valley** San Diego Poway La Presa 15 30 60 Miles Robinson, NCEAS, NLS, OS, NMA, Geodatastyrelsen, Rijkswaterstaat, GSA, Geoland, FEMA, Interma

# Multiplier Effect Study Areas

- 20 areas with an average 360 parcels
- Three areas chosen
   with no rebate
   participants (blue dots)
- Additional areas in Irvine Ranch Water District analyzed for comparison

## Sample Study Area



- Red dots: rebate program participants
- Green dots: nonparticipants
- Darker color higher concentration of program participants

Turf Multiplier Study Results For every 100 turf rebate participants, an additional 132 parcels converted their turf because of the program.



# City of Alameda City Hall and City Hall West Lawn Conversion Projects



29,000 sq ft

9,000 sq ft



#### **Timeline**

- 4/4/2014 presented a plan to Council to reduce the City's water use by 20%
- 6/2/2015 provided Council an update on reaching 29% reduction
- 9/3/2019 Council adoption of Climate Action and Resiliency Plan
- 9/8/2021 presented additional measures to Council to reduce municipal water use; Council directed staff to move forward with measures that had upfront costs (rain sensitive "smart" irrigation and lawn conversions)
- 12/2/2021 Historic Advisory Board to obtain Certificate of Approvals; issued only for City Hall
- 1/25/2022 launched website, online survey about designs and hosted a community meeting
- 5/17/2022 Council awards construction contract for City Hall
- 9/1/2022 Historic Advisory Board; issued for City Hall West
- 11/1/2022 Council accepted work at City Hall
- 10/3/2023 Council awards construction contract for City Hall West

#### **PROJECT COSTS**

#### Construction

\$68K in design for both sites,10K remaining \$200K for City Hall \$460K for City Hall West

#### Ongoing Maintenance (TBD)

Will do a new solicitation with requirement for ReScape Maintenance Qualification





#### **BUILDING RESILIENCY**

 We provided Council with the numbers and cents and put work in the context of resiliency goals:

"Three percent of the nation's energy is used to pump and treat water, so conserving water conserves energy that reduces greenhouse gas pollution. In addition, the frequency, intensity, and duration of drought events is expected to increase with climate change. Implementing measures that lead to permanent water use reductions will build resiliency in the face of climate change."

Estimates with contracted prevailing wage

City Facility	Lawn, Sq Ft	Conversion Cost	Estimated Annual Reductions (gallons)
City Hall	6,400	\$108,800	192,000
City Hall West	29,000	\$493,000	870,000
Fire Station #2	1,045	\$17,765	31,350
Fire Station #4	1,900	\$32,300	57,000
Mastick Senior Center	2,300	\$39,100	69,000
Officer's Club	13,000	\$221,000	390,000
Recreation and Park Admin Building	1,500	\$25,500	45,000
Veteran's Building	5,800	\$98,600	174,000
Little John Park	29,000	\$493,000	870,000
Leydecker Park	12,000	\$204,000	360,000
Washington Park	36,000	\$612,000	1,008,000
Tota	al All Facilities:	\$2,345,065	4,138,350 (3% of annual City usage)

How does AB 1572 relate to the Model Water Efficiency Landscape Ordinance (MWELO)?



#### MWELO uses "recreational" to denote functional turf

Prescriptive Compliance option (Appendix D, 3.): Plant material shall comply with all of the following:

- For residential areas, install climate adapted plants that require occasional, little or no summer water (average WUCOLS plant factor 0.3) for 75% of the plant area excluding edibles and areas using recycled water.
- For non-residential areas, install climate adapted plants that require occasional, little or no summer water (average WUCOLS plant factor 0.3) for 100% of the plant area excluding edibles and areas using recycled water (SLA's)

Performance Compliance Option (traditional process):

ETAF – Evapotranspiration Adjustment Factor = 0.45

#### State Water Resources Control Board

Do you have any insight on how AB 1572 will be enforced?

For water utilities, how does AB 1572 relate to the Long-Term framework?



#### Summary



- Plan for turf conversions
  - Prioritize locations
  - Community buy in
  - Political support
  - Resources
  - Peer to peer mentoring
- EBMUD rebates and resources including DIY videos at ebmud.com/watersmart
- Invite EBMUD to Accounts Manager/HOA meeting
- Valley Water Landscape Summit February 29; Allied Landscape Water Use Summit March 13.
- Check out Bureau of Reclamation WaterSmart Water and Energy Grants
- For inspiration attend Spring Garden Tours; visit a local demonstrations gardens found at EBMUD Sustainable Landscape Map.
- For ongoing water savings go to My Water Reports and for irrigation only accounts sign up for Water Budgets Reports.





# Q and A



## Thank you!

Kristin.Bowman@ebmud.com

KGuerrero@mwdh2o.com

ESmith@alamedaca.gov

Julie.Saare-Edmonds@water.ca.gov

Karina.Herrera@waterboards.ca.gov

