

BOARD OF DIRECTORS EAST BAY MUNICIPAL UTILITY DISTRICT

375 - 11th Street, Oakland, CA 94607

Office of the Secretary: (510) 287-0440

Notice of Location Change

REDISTRICTING AD HOC COMMITTEE

Tuesday, November 23, 2021 9:00 a.m. **Virtual**

In accordance with Government Code section 54953(e), <u>this meeting will be</u> <u>conducted by webinar and teleconference only</u>. A physical location will not be provided for this meeting.

Dated: November 18, 2021

Rischa S. Cole

Secretary of the District

W:\Board of Directors - Meeting Related Docs\Notices\Notices 2021\112321 Redistricting Ad Hoc Committee





BOARD OF DIRECTORS EAST BAY MUNICIPAL UTILITY DISTRICT

375 - 11th Street, Oakland, CA 94607

Office of the Secretary: (510) 287-0440

AGENDA

Redistricting Ad Hoc Committee Tuesday, November 23, 2021 9:00 a.m. **Virtual**

Location

In accordance with Government Code section 54953(e), this meeting will be conducted by webinar and teleconference only. A physical location will not be provided for this meeting.

Committee Members John A. Coleman, Doug Linney, and Marguerite Young

*** Please see appendix for public participation instructions***

ROLL CALL:

PUBLIC COMMENT: The Board of Directors is limited by State law to providing a brief response, asking questions for clarification, or referring a matter to staff when responding to items that are not listed on the agenda.

DETERMINATION AND DISCUSSION:

1. 2021-2022 Redistricting Update

(Cole)

ADJOURNMENT:

Disability Notice

If you require a disability-related modification or accommodation to participate in an EBMUD public meeting please call the Office of the Secretary (510) 287-0404. We will make reasonable arrangements to ensure accessibility. Some special equipment arrangements may require 48 hours advance notice.

Document Availability

Materials related to an item on this Agenda that have been submitted to the EBMUD Board of Directors within 72 hours prior to this meeting are available for public inspection in EBMUD's Office of the Secretary at 375 11th Street, Oakland, California, during normal business hours, and can be viewed on our website at www.ebmud.com.

W:\Agendas\Agendas 2021\112321_Redistricting Ad Hoc Ctte.doc

B EBMUD

APPENDIX

Redistricting Ad Hoc Committee Meeting Tuesday, November 23, 2021 9:00 a.m.

EBMUD public Board meetings will be conducted via Zoom. *Board committee meetings are recorded, and live-streamed on the District's website.*

Please visit this page beforehand to familiarize yourself with Zoom. https://support.zoom.us/hc/en-us/articles/201362193-Joining-a-Meeting

Online

https://ebmud.zoom.us/j/93185422462?pwd=NHFmVXlueEl2bytyT25ka3VFOExXZz09

Webinar ID: 931 8542 2462

Passcode: 906719

By Phone

Telephone: 1 669 900 6833 **Webinar ID:** 931 8542 2462

Passcode: 906719

International numbers available: https://ebmud.zoom.us/u/keyqPYUq11

Providing public comment

The EBMUD Board of Directors is limited by State law to providing a brief response, asking questions for clarification, or referring a matter to staff when responding to items that are not listed on the agenda.

If you wish to provide public comment please:

- Use the raise hand feature in Zoom to indicate you wish to make a public comment https://support.zoom.us/hc/en-us/articles/205566129-Raising-your-hand-in-a-webinar
 - o If you participate by phone, press *9 to raise your hand
- When prompted by the Secretary, please state your name, affiliation if applicable, and topic
- The Secretary will call each speaker in the order received
- Comments on **non-agenda items** will be heard at the beginning of the meeting
- Comments on agenda items will be heard when the item is up for consideration
- Each speaker is allotted 3 minutes to speak; the Committee Chair has the discretion to amend this time based on the number of speakers
- The Secretary will inform each speaker when the allotted time has concluded

Submitting written comments or materials

- Email written comments or other materials for the Board of Directors to SecOffice@ebmud.com.
- Please indicate the meeting date and agenda item number or non-agenda item in the subject of the email. Contact information is optional.
- Please email by 4 p.m. the day prior to the scheduled Committee meeting; written comments and other materials submitted to the Board of Directors will be filed in the record.

EAST BAY MUNICIPAL UTILITY DISTRICT

DATE: November 18, 2021

MEMO TO: Board of Directors

THROUGH: Clifford C. Chan, General Manager

FROM: Rischa S. Cole, Secretary of the District

SUBJECT: 2021-2022 Redistricting Update

SUMMARY

The Redistricting Ad Hoc Committee (Committee) met on October 26, 2021 to review three proposals to adjust the boundaries between Wards 5 and 7 to bring both ward populations within three percent of the target ward population of 211,060. At the October 26 meeting, the Committee voted to submit Proposal 1 to the Board for consideration at the November 23, 2021 Board meeting. However, upon further review, staff recommends holding an additional Committee meeting on November 23 to receive public comment on the three proposals. An update on redistricting efforts and the three proposals will be presented at the November 23, 2021 Redistricting Ad Hoc Committee meeting.

DISCUSSION

At the October 26, 2021 Committee meeting, staff reviewed ward population data based on final census data released by the U.S. Census Bureau on September 30 and updated service area and target ward population numbers. Based on the updated census data, the District's total service area population is 1,477,418 and the target ward population is 211,060. Using the Committee's adopted target ward population deviation of three percent, staff presented three proposals to adjust the boundaries between Wards 5 and 7 to bring those wards within the target ward population.

- **Proposal 1:** move an area of San Lorenzo that is east of Highway 880 from Ward 5 to Ward 7. This area is south of San Lorenzo Creek between 880 and the Southern Pacific Railroad and has a population of 4,637. This proposal would decrease the Ward 5 population from 217,878 to 213,241 and increase the Ward 7 population from 207,016 to 211,653.
- **Proposal 2:** move an area of San Lorenzo that is east of Highway 880 and south of Lansing Way from Ward 5 to Ward 7. This area is a subset of Proposal 1 and would move one census block with a population of 508 from Ward 5 to Ward 7. This proposal would decrease the Ward 5 population from 217,878 to 217,370 and increase the Ward 7 population from 207,016 to 207,524.
- **Proposal 3:** move the Greenhouse Marketplace area in San Leandro from Ward 5 to Ward 7 which extends along San Lorenzo Creek. The City of San Leandro is already divided between Wards 5 and 7 by Highway 880. This proposal would decrease the Ward 5 population from 217,878 to 217,271 and increase the Ward 7 population from 207,016 to 207,623.

2021-2022 Redistricting Update Redistricting Ad Hoc Committee November 18, 2021 Page 2

Updated Maps from October 26 Committee Meeting

Staff provided a service area map showing the population increase/decrease between the 2010 and 2020 census per census tract. The map included an incorrect number for the population in Kensington. Staff confirmed there were no other errors on the map. Attachment 1 is an updated map with the correct population for Kensington. The Committee also requested maps showing the three proposals (Attachments 2-5) and a map depicting census block information for Proposal 1 (Attachment 3).

Public Meeting for Affected Residents in San Leandro/San Lorenzo

During the October 26 Committee meeting, staff was asked to consider holding an in-person public meeting in the San Leandro/San Lorenzo area to update residents about the District's redistricting proposals. Staff researched potential meeting locations and determined none of the prospective agencies were accepting reservations for in-person meetings for January or February 2022. The Committee voted to submit Proposal 1 to the Board for consideration at the November 23 Board meeting; however, staff recommended conducting a Committee meeting on this date to provide an additional opportunity for the public to comment on the three proposals before the Board makes its determination on a final proposal to present at public hearings in February and March 2022. Staff will conduct targeted outreach to residents in San Leandro/San Lorenzo as well as post information on Nextdoor for the entire service area to publicize the November 23 meeting. At the November 23 meeting, the Committee will receive public comment and will submit the three proposals for review and consideration at the January 11, 2022 Board meeting.

NEXT STEPS

Staff will present the three redistricting proposals at the November 23 meeting and the public will have the opportunity to provide comments. The Committee is scheduled to submit the three proposals for review and consideration at the January 11, 2022 Board meeting. The Board's approved final proposal will be presented at public hearings in February and March 2022.

CCC:RSC

Attachments: 1. Map – Updated population increase/decrease 2010 to 2020 per census tract

2. Map – Redistricting Proposals 1, 2 and 3

3. Map – Census Block Population for Propsal 1

4. Map – Census Block Population for Propsal 2

5. Map – Census Block Population for Propsal 3

I:\SEC\2021 Board Related Items\112321 Redistricting Committee\OGM - 2021-2022 Redistricting Update.docx

EAST BAY MUNICIPAL UTILITY DISTRICT

DATE: November 18, 2021

MEMO TO: Board of Directors

THROUGH: Clifford C. Chan, General Manager

FROM: Rischa S. Cole, Secretary of the District RC

SUBJECT: 2021-2022 Redistricting Update

SUMMARY

The Redistricting Ad Hoc Committee (Committee) met on October 26, 2021 to review three proposals to adjust the boundaries between Wards 5 and 7 to bring both ward populations within three percent of the target ward population of 211,060. At the October 26 meeting, the Committee voted to submit Proposal 1 to the Board for consideration at the November 23, 2021 Board meeting. However, upon further review, staff recommends holding an additional Committee meeting on November 23 to receive public comment on the three proposals. An update on redistricting efforts and the three proposals will be presented at the November 23, 2021 Redistricting Ad Hoc Committee meeting.

DISCUSSION

At the October 26, 2021 Committee meeting, staff reviewed ward population data based on final census data released by the U.S. Census Bureau on September 30 and updated service area and target ward population numbers. Based on the updated census data, the District's total service area population is 1,477,418 and the target ward population is 211,060. Using the Committee's adopted target ward population deviation of three percent, staff presented three proposals to adjust the boundaries between Wards 5 and 7 to bring those wards within the target ward population.

- **Proposal 1:** move an area of San Lorenzo that is east of Highway 880 from Ward 5 to Ward 7. This area is south of San Lorenzo Creek between 880 and the Southern Pacific Railroad and has a population of 4,637. This proposal would decrease the Ward 7 population from 217,878 to 213,241 and increase the Ward 5 population from 207,016 to 211,653.
- **Proposal 2:** move an area of San Lorenzo that is east of Highway 880 and south of Lansing Way from Ward 5 to Ward 7. This area is a subset of Proposal 1 and would move one census block with a population of 508 from Ward 5 to Ward 7. This proposal would decrease the Ward 7 population from 217,878 to 217,370 and increase the Ward 5 population from 207,016 to 207,524.
- **Proposal 3:** move the Greenhouse Marketplace area in San Leandro from Ward 5 to Ward 7 which extends along San Lorenzo Creek. The City of San Leandro is already divided between Wards 5 and 7 by Highway 880. This proposal would decrease the Ward 7 population from 217,878 to 217,271 and increase the Ward 5 population from 207,016 to 207,623.

2021-2022 Redistricting Update Redistricting Ad Hoc Committee November 18, 2021 Page 2

Updated Maps from October 26 Committee Meeting

Staff provided a service area map showing the population increase/decrease between the 2010 and 2020 census per census tract. The map included an incorrect number for the population in Kensington. Staff confirmed there were no other errors on the map. Attachment 1 is an updated map with the correct population for Kensington. The Committee also requested maps showing the three proposals (Attachments 2-5) and a map depicting census block information for Proposal 1 (Attachment 3).

Public Meeting for Affected Residents in San Leandro/San Lorenzo

During the October 26 Committee meeting, staff was asked to consider holding an in-person public meeting in the San Leandro/San Lorenzo area to update residents about the District's redistricting proposals. Staff researched potential meeting locations and determined none of the prospective agencies were accepting reservations for in-person meetings for January or February 2022. The Committee voted to submit Proposal 1 to the Board for consideration at the November 23 Board meeting; however, staff recommended conducting a Committee meeting on this date to provide an additional opportunity for the public to comment on the three proposals before the Board makes its determination on a final proposal to present at public hearings in February and March 2022. Staff will conduct targeted outreach to residents in San Leandro/San Lorenzo as well as post information on Nextdoor for the entire service area to publicize the November 23 meeting. At the November 23 meeting, the Committee will receive public comment and will submit the three proposals for review and consideration at the January 11, 2022 Board meeting.

NEXT STEPS

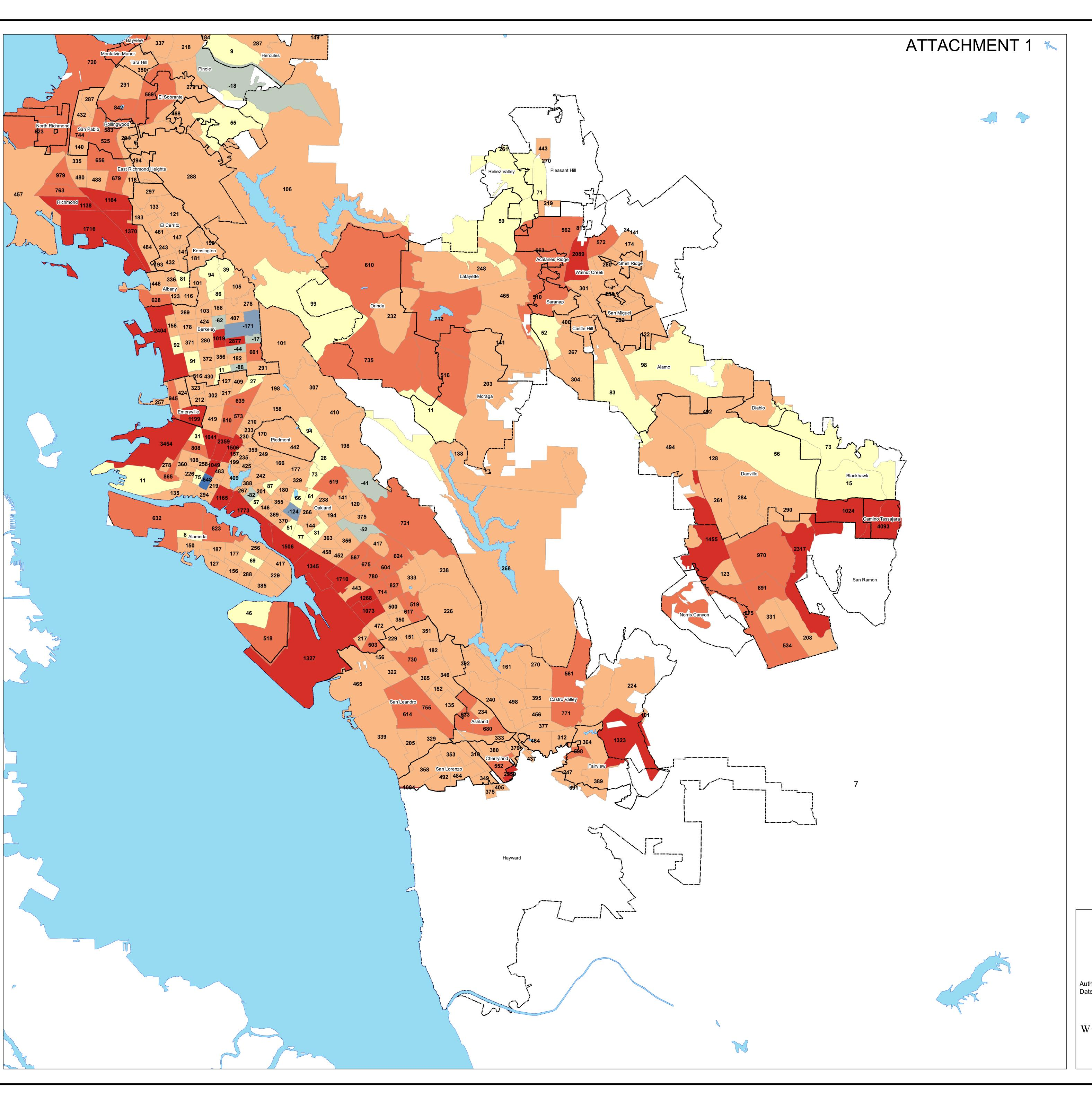
Staff will present the three redistricting proposals at the November 23 meeting and the public will have the opportunity to provide comments. The Committee is scheduled to submit the three proposals for review and consideration at the January 11, 2022 Board meeting. The Board's approved final proposal will be presented at public hearings in February and March 2022.

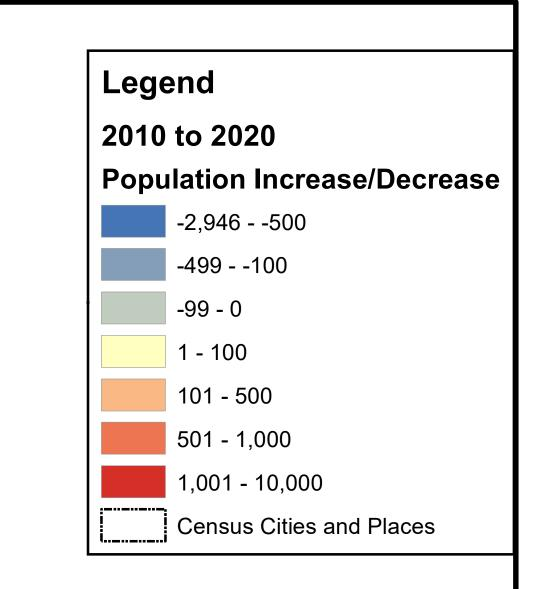
CCC:RSC

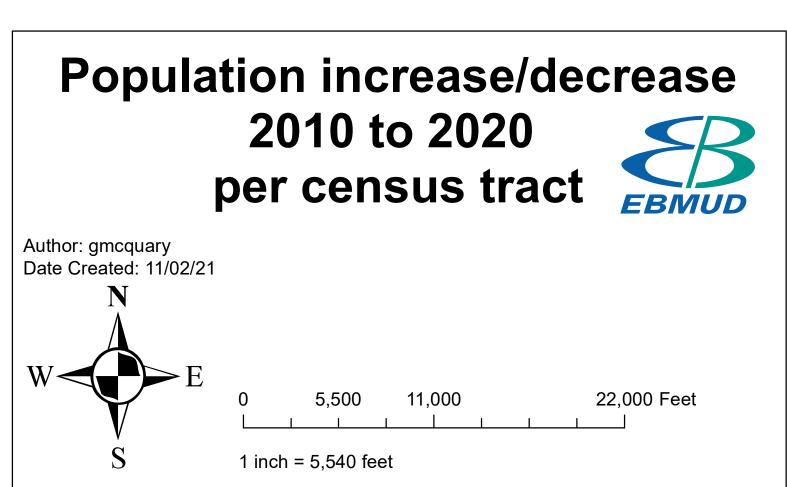
Attachments:

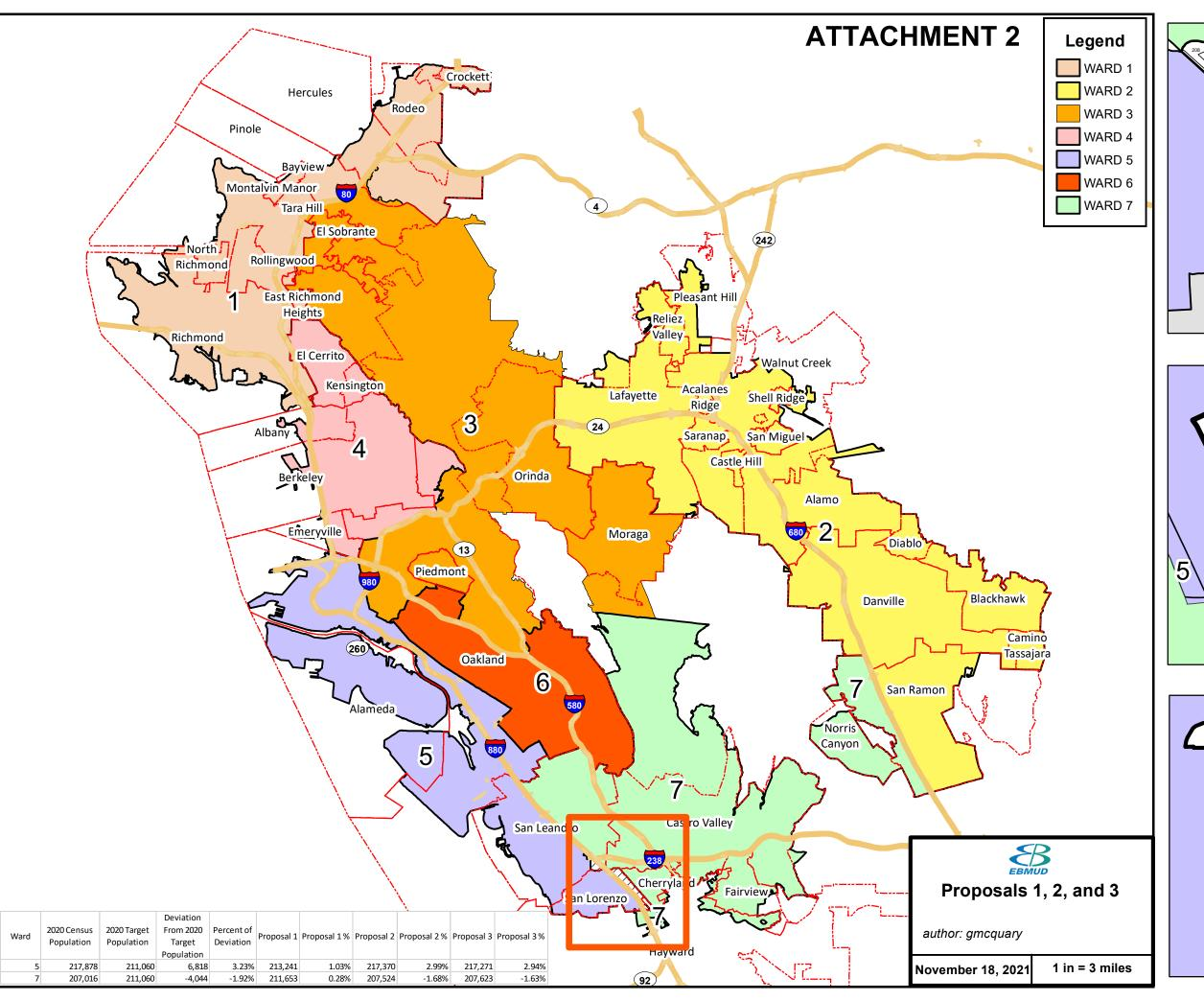
- 1. Map Updated population increase/decrease 2010 to 2020 per census tract
- 2. Map Redistricting Proposals 1, 2 and 3
- 3. Map Census Block Population for Propsal 1
- 4. Map Census Block Population for Propsal 2
- 5. Map Census Block Population for Propsal 3

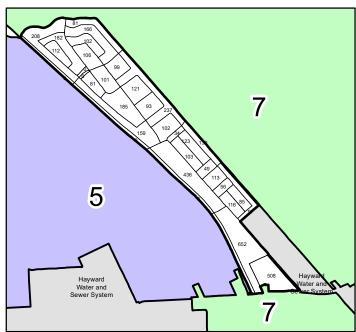
 $I:\SEC\2021\ Board\ Related\ Items\112321\ Redistricting\ Committee\OGM-2021-2022\ Redistricting\ Update.docx$



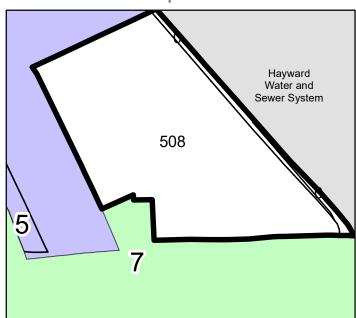




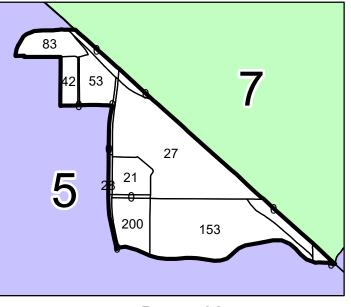




Proposal 1



Proposal 2



Proposal 3

